

DELHI DEVELOPMENT AUTHORITY

MASTER PLAN SECTION

6th Floor, Vikas Minar
I.P. Estate, New Delhi -110002

E-File No.- PLG/MP/0013/2021/F- 355 1/-0/o DY DIRECTOR (PLG)MP AND DC/

Date: 22.06.2021

Subject: Minutes of the 7th Technical Committee meeting of DDA for the year 2021 held on 14.06.2021.

The 7th Technical Committee Meeting of DDA for the year 2021 held under the chairmanship of Vice Chairman, DDA through online mode on 'Webex' portal on **Monday**, **14.06.2021** at **11:00 AM**. The list of the participants is annexed. Please find enclosed herewith a copy of the minutes of the same for information and further necessary action.

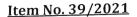
Manju Paul) 22/06/2 Addl. Commissioner (Plg)-I

To:

- 1. Vice Chairman, DDA
- 2. Engineer Member, DDA
- 3. Member (Admin. & LM),DDA
- 4. Commissioner (Plg.),DDA
- 5. Chief Planner, TCPO
- 6. Chief Architect, HUPW,DDA
- 7. Chief Architect, NDMC
- 8. Chief Engineer (Property Development), DMRC
- 9. Chief Engineer (Elect.),DDA
- 10. Addl. Commr. (Plg.)-II, DDA
- 11. Addl. Commr. (Plg.)-III, DDA
- 12. Addl. Commr. (Plg.)-IV, DDA
- 13. Addl. Commr. (Landscape),DDA
- 14. Secretary, DUAC
- 15. Chief Town Planner, (SDMC, NDMC, EDMC)
- 16. Sr. Architect, (HQ-1), CPWD, NirmanBhawan
- 17. Dy. Commr. of Police (Traffic), Delhi
- 18. Land & Development Officer,(L&DO)
- 19. Director, Fire Service, GNCTD

Special Invitees:

1. Additional Chief Architect, V.C. Office, DDA



Confirmation of the Minutes of 6^{th} Technical Committee meeting held on 20.05.2021. PLG/MP/0012/2021/F-1/-0/o DY DIRECTOR (PLG)MP AND DC/

Since no observations/comments were received, the minutes of the 6^{th} Technical Committee held on 20.05.2021 were confirmed as circulated.

Item No. 40/2021

Proposal regarding increase in height restriction from 276 MSL to 293.99 MSL for IGNOU Campus, Maidangarhi, New Delhi falling in Planning Zone – J, as per the NOC received from Airport Authority India. PLG/MP/0021/2021/F-20/-0/o DIRECTOR (PLG)UC AND ZONE J

The agenda was presented by Director (Plg), Zone J. After detailed deliberations, the relaxation in height as proposed in the agenda item was approved.

Item No. 41/2021

Planning permission for Petrol Pump/CNG station on Private Land Khasra No. 65/11/2(0-12), 12/2(3-19), (65/11/2& 65/12/2), village - Bakhtawarpur, Taluka - Alipur, District North, Delhi in view of notified regulations dated 08.03.2019. PLG/MP/0002/2021/F-7/-0/o ADDL. COMMR(PLG-PROJ MPMR)

The agenda was presented by Addl. Comm. (Plg.)- II. It was discussed that the site under reference would require to be shifted to ensure availability of 50.0 m distance from the intersection. After detailed deliberations, the agenda item was approved for Temporary Permission as per the General Provisions approved in the 4th and 7th Technical Committee Meeting of 2020.

Further, based on the observations of CTP, SDMC, it was decided that the 30.0 m road on which the fuel station is being proposed be suitably earmarked on the Layout plan / Zonal Plan.

The meeting ended with the vote of thanks to the chair.

Majn M.

ANNEXURE-I

List of participants of 7^{th} Technical Committee meeting for the year 2021 dated

DELHI DEVELOPMENT AUTHORITY

- 1. Vice Chairman, DDA
- 2. Engineer Member, DDA
- 3. Member (Admin. & LM),DDA 4.
- Commissioner (Plg.), DDA 5.
- Chief Architect, HUPW,DDA
- 6. Addl. Commissioner (Plg.) -I 7.
- Addl. Chief Architect, VC Office
- 8. Addl. Commissioner (Plg.)-II
- 9, Addl. Commissioner (Plg.)-IV
- 10. Director (Plg), Zone J

Representatives of the following Organizations has also attended the meeting:

- 1. TCPO
- 2. East Delhi Municipal Corporation
- North Delhi Municipal Corporation 3.
- South Delhi Municipal Corporation 4.
- Ms Renu Bhutani, Sr. Architect, CPWD 5.
- Delhi Fire Service 6.
- 7. Delhi Urban Arts Commission

Majn d.

DELHI DEVELOPMENT AUTHORITY MASTER PLAN SECTION 6th FLOOR, VIKAS MINAR I.P. Estate, New Delhi - 110002

Phone No.: 23370507

E-File No.- PLG/MP/0013/2021/F-1/-O/o DY DIRECTOR (PLG)MP AND DC/322

Date: 08.06.2021

MEETING NOTICE

The 7th Technical Committee Meeting of DDA for the year 2021 will be held under the chairmanship of Vice Chairman, DDA through online mode on 'Webex' portal on Monday, 14.06.2021 at 11:00 AM. The ID for the same is 184 627 1830 and the password is **12345**.

It is requested to make it convenient to attend the meeting.

Marjn Paul)
(Manju Paul)
Addl. Commissioner (Plg.)-1
8/06/2021

To:

- 1. Vice Chairman, DDA
- 2. Engineer Member, DDA
- 3. Member (Admin & LM), DDA
- 4. Commissioner (Plg.)
- 5. Chief Planner, TCPO
- 6. Chief Architect, HUPW, DDA
- 7. Chief Architect, NDMC
- 8. Chief Engineer (Property Development), DMRC
- 9. Chief Engineer (Elect.), DDA
- 10. Addl. Commr. (Plg.)-II, DDA
- 11. Addl. Commr. (Plg.)-III, DDA
- 12. Addl. Commr. (Plg.)-IV, DDA
- 13. Addl. Commr. (Landscape), DDA
- 14. Secretary, DUAC
- 15. Chief Town Planner, (SDMC, NDMC, EDMC)
- 16. Sr. Architect, (HQ-1), CPWD, Nirman Bhawan
- 17. Dy. Commr. of Police (Traffic), Delhi
- 18. Land & Development Officer, (L&DO)
- 19. Director, Fire Service, GNCTD

Special Invitees:

1. Addl. Chief Architect, VC Office, DDA

 $\frac{INDEX}{07^{\text{th}}\, Technical\, Committee\, Meeting\, to\, be\, held\, on\, 14.06.2021}$

Sl. No.	Item No.	Subject	Page No.
1.	39/2021	Confirmation of the Minutes of 6 th Technical Committee meeting held on 20.05.2021. PLG/MP/0012/2021/F-1/-O/o DY DIRECTOR (PLG)MP AND DC/	1-3
3.	40/2021	Proposal regarding increase in height restriction from 276 MSL to 293.99 MSL for IGNOU Campus, Maidangarhi, New Delhi falling in Planning Zone – J, as per the NOC received from Airport Authority India. PLG/MP/0021/2021/F-20/-0/o DIRECTOR (PLG)UC AND ZONE J	4-20
4.	41/2021	Planning permission for Petrol Pump/CNG station on Private Land Khasra No. 65/11/2(0-12), 12/2(3-19), (65/11/2& 65/12/2), village - Bakhtawarpur, Taluka - Alipur, District North, Delhi in view of notified regulations dated 08.03.2019. PLG/MP/0002/2021/F-7/-O/o ADDL. COMMR(PLG-PROJ MPMR)	21-53



DELHI DEVELOPMENTAUTHORITY
MASTER PLANSECTION
6" Floor, Vikas Minar
I.P. Estate, New Delhi –110002

Date: 28.05.2021

E-File No.- PLG/MP/0012/2021/F-1/-O/o DY DIRECTOR (PLG)MP AND DC/315

Subject: Minutes of the 6th Technical Committee meeting of DDA for the year 2021 held on 20.05.2021.

The 6th Technical Committee Meeting of DDA for the year 2021 held under the chairmanship of Vice Chairman, DDA through online mode on 'Webex' portal on **Thursday**, 20.05.2021 at 11:00 AM. The list of the participants is annexed. Please find enclosed herewith a copy of the minutes of the same for information and further necessary action.

(Manju Paul)

Addl. Commissioner (Plg)-l

To:

- 1. Vice Chairman, DDA
- 2. Engineer Member, DDA
- 3. Member (Admin. & LM), DDA
- 4. Commissioner (Plg.),DDA
- 5. Chief Planner, TCPO
- 6. Chief Architect, HUPW DDA
- 7. Chief Architect, NDMC
- 8. Chief Engineer (Property Development), DMRC
- 9. Chief Engineer (Elect.),DDA
- 10. Addl. Commr. (Plg.)-II, DDA
- 11. Addl. Commr. (Plg.)-III, DDA
- 12. Addl. Commr. (Plg.)-IV, DDA
- 13. Addl. Commr. (Landscape), DDA
- 14. Secretary, DUAC
- 15. Chief Town Planner, (SDMC, NDMC, EDMC)
- 16. Sr. Architect, (HQ-1), CPWD, NirmanBhawan
- 17. Dy. Commr. of Police (Traffic), Delhi
- 18. Land & Development Officer,(L&DO)
- 19. Director, Fire Service, GNCTD

Special Invitees:

1. Additional Chief Architect, V.C. Office, DDA

Item No. 37/2021

Confirmation of the Minutes of 5th Technical Committee meeting held on 25.03.2021.

PLG/MP/0009/2021/F-1/-O/o DY DIRECTOR (PLG)MP AND DC/

Since no observations/comments were received, the minutes of the 5th Technical Committee held on 25.03.2021 were confirmed as circulated.

Item No. 38/2021

Change of land use and relaxation in height for Multi level parking construction at Idgah Road in Delhi walled city area. PLG/MP/0018/2021/F-3/-O/o DY DIRECTOR (PLG)MP AND DC

The agenda was presented by CTP, North DMC and their experts. After detailed deliberations, the agenda item was approved and recommended for further processing under Section 11A of DD Act 1957.

The meeting ended with the vote of thanks to the chair.

Majn

ANNEXURE-I

List of participants of 6th Technical Committee meeting for the year 2021 dated 20.05,2021.

DELHI DEVELOPMENT AUTHORITY

- 1. Vice Chairman, DDA
- 2. Engineer Member, DDA
- 3. Member (Admin. & LM), DDA
- 4. Chief Architect, HUPW,DDA
- 5. Addl. Commissioner (Plg.) -I
- 6. Addl. Chief Architect, VC Office
- 7. Addl. Commissioner (Plg.)-II
- 8. Addl. Commissioner (Plg.)-III
- 9. Addl. Commissioner (Plg.)-IV

Representatives of the following Organizations has also attended the meeting:

- 1. TCPO
- 2. East Delhi Municipal Corporation
- 3. North Delhi Municipal Corporation
- 4. South Delhi Municipal Corporation
- 5. Sr. Architect, CPWD
- 6. Delhi Fire Service

Majn.

दिल्ली विकास प्राधिकरण DELHI DEVELOPMENT AUTHORITY

Subject: Proposal regarding increase in height restriction from 276 MSL to 293.99 MSL for IGNOU Campus, Maidangarhi, New Delhi falling in Planning Zone – J, as per the NOC received from Airport Authority India.

No.: PLG/MP/0021/2021/F-20

1.0 BACKGROUND

- 1.1 The layout plan of about 151 acres of IGNOU Campus at Maidangarhi, Delhi was approved by the MCD.
- 1.2 The matter regarding applicable development control norms to IGNOU Campus was discussed in the Technical Committee of DDA in its meeting held on 13.04.1987 vide Item No. 12(Annexure 'A'). In the agenda placed before the Technical Committee, the following wasproposed:

"Since the lowest level of land varies from 247.5 mts. near the Approach Road level to 272.5 mts. at the highest level, it is proposed that the height of the buildings should be restricted to 276 mts. i.e. not more than single storeyed building at the highest point. This shall enable a maximum height of 26 mtr. as permissible in the institutional buildings in accordance with the Governments notification of 1976. Since, presently there is a ban of heights more than 45 ft; flexibility can be kept in view for the height upto 26 mtrs."

1.3 Based on the restriction of height of institutional use premises as per the provisions in MPD-1962 and Central Government notification dated 24.12.1976(Annexure 'B'). the Technical Committee recommended the following:

"The height of the buildings shall be planned keeping in view the various controls on the site and in no case the buildings shall be above 276 metres MSL and further subject to that no block within this height should be more than 26 metres in height."

- 1.4 Vice Chancellor, IGNOU vide letter dated 18.10.2015 had requested for enhancement of Ground Coverage and FAR as per MPD- 2021 at IGNOU Campus, Maidangarhi. In response, DDA vide letter dated F.20(11)88/MP/D-72 dated 22.03.2016 had conveyed the development control norms for Educational Facilities (Higher Education) as per MPD-2021(Annexure- 'C').
- 1.5 Registrar (I/c), IGNOU, Delhi vide letter No. Reg(Admin.)/2021/10427 dated 03.03.2021 (Annexure- 'D') submitted the following:
 - a. CPWD has developed the scheme of the proposed Admin Block and V.C. Residence at IGNOU Campus which consist of Administrative Block (G+5) and V.C. Residence (G+1).

- b. DDA Technical Committee vide Minutes of Meeting No. 47 dated 27.04.1987 recommended that "in no case the building shall be above 276 MSL and further subject to that no block within this height shall be more than 26m in height."
- c. Fresh NOC for height clearance was obtained from Airport Authority of India vide letter dated 24.02.2021 wherein permissible top elevation above Mean Sea Level (AMSL) is 293.99 mtrs. The NOC is valid upto22.02.2029.
- d. <u>IGNOU has requested to increase height restriction of 276 MSL to 293.99 MSL as per the latest NOC received from Airport Authority of India.</u>

2.0 EXAMINATION

- 2.1 As per Development Controls for Education Facilities (Higher Education) stipulated under Table 13.6 of MPD- 2021, the maximum permissible height for 'University Campus' is 37m. (Annexure 'E')
- 2.2 In view of MPD-2021 norms at the lowest and highest level (MSL) of land within IGNOU campus, the maximum height works out to be as below:

a. At the lowest level (247.5 m MSL + 37 m): 284.5 m above MSL b. At the highest level (272.5 m MSL + 37 m): 309.5 m above MSL

2.3 <u>MSL at the highest level of land within IGNOU campus in terms of MPD-2021 norms</u> works out to be beyond the maximum permissible height as per NOC from AAI i.e. 293.99 MSL.

3.0 PROPOSAL

Based on the above examination, it is proposed that the maximum permissible height of the buildings at IGNOU Campus, Maidangarhi, Delhi shall be 37 m(as per MPD - 2021) or 293.99 m above MSL(as per AAI), whichever is lower.

4.0 RECOMMENDATIONS

Proposal as contained in Para 3.0 above is placed before the Technical Committee for consideration.

Sd/	Sd/	Sd/
Addl. Commissioner (Plg.)- II	Director (Plg.)	Asstt. Director (Plg.)
	UC, J & G(UE)	UC&J

Item No.12.

sub:

Change of land use of an area measuring 100 acres from "Agricultural green belt" to "Institutional" (Education-IGNOU) in village Madan Garhi, New Delhi - Supply of evelopment controls of site - Reg. F.20(11)/86-MP.

A request has been received from the IGNOU for supplying development controls so that the desired construction could take place early.

- 2. Earlier, the proposal for change of land use was discussed in the Technical Committee meeting held on 8.8.86 and the same was approved wherein stating that the proposal university site may be incorporated in draft PDP-2001 subject to the condition that out of 100 acres, a chunk of 50 to 60 acres be exclusively used for plantation and greenary. Out of balance 50 acres, buildings required for the university may be planned to the minimum extent for which the regulations may be worked out after obtaining the requirement of the university.
- 3. The land is rocky and uneven and was being used for stone quarying which has left extensive and deep borrow pits all over the site. The area at present is almost completely dovoid of any vegetation due to lack of good topsoil. For developing this university, the following development controls are suggested.
- 1) Ground Caferage:
 This shall be limited to a maximum of 10% of the total site of
 the university to keep large areas for afforestation plantation and
 spreenary.
- The maximum permissible floor area ratio shall be restricted to 40 on the over all area.
- iii) <u>Set-backs:</u>
 The minimum setbacks on all sides shall be 20 mtrs.
- Height:
 Since the lowest level of land verious from 247.5 mts. near the Approach Road level to 272.5 mts. at the highest level, it is proposed that the height of the buildings should be restricted to 276 mts. It. not more than single storeyed building at the highest point. This start

Contd.

enable a maximum height of 26 mtr. as permissible in the institutional buildings inaccordance with the Government's notification of 1976. Since, presently there is a ban of heights more than 45 ft; flexibility can be kept in view for the height upto 26 mtrs.

- v) Basement:
 Basement may by permitted inaccordance with the general provision of building tye-laws.
- vi) Parking:
 Parking shall be allowed as per the provisions for institutional buildings.
- vii) Roads.

The moximum 10% of the total area may be used for roads walk-

ways and open parking.

viii) Other controls:

The green areas under forestation/plantation etc. shall be continuous except for roads and walkways and at no place they shall be less than 30 mts. deep.

4. The above regulations are placed before the Technical Committee for its consideration.

The Technical Normal the examined the development controls which shall be applicable for the development of Indira Gandhi

Nation 1 Open University and recommended the following controls:

- a) Ground coverage shell be limited to 12.5% of the total site keeping in view that the large area is to be used for afforestation/plendation and for greenary.
- b) The maximum FAR shall be restricted to 40.
- c) The minimum set backs shall be 20 mts. all around.
- d) Height The height of the buildings shall be planed keeping in view the various on the site and in no case the buildings shall be above 276 metres MSL and further subject to that no block within this neight should be more than 26 metres in height.
- o) Parking shall be allowed as per the norms followed for institutional buildings i.e. at the rate of 1,33 car space of 1000 sq.ft. built up area.
- Area under circulation i.e. roads and open parking shall be restricted to 10% of the site area.

Trod undse Faristation and Land Scapping - The pay not produced to the pay not produced to the pay the

the offerestation arise wherever there are connected

F.A.R.

Maximum plot

(1) 0.25 to 1.00 . (2) Above 1.00 to 3.00 (3) Above 3.00 to 7.00 (4) Above 7.00 .

The following sliding scale of coverages and floor area ratios

(f) Extensive Industries.

-
Industries,
Cight
-

Minimum frontage Maximum plot area e following slidin is prescribed A be	ding	scale of covera	ស្ត សូត្	Overages	Minimum frontage 40 feet Maximum plot area two acres (May be relaxed in special cases upto 7 acres). The following sliding scale of coverages and floor area is prescribed.	Plot area in a
--	------	-----------------	-------------	----------	--	----------------

Plot area in acres

WILL DE BIJOWED AS IN the Case of a flatted factory.

Plot area in acres	ı	Maximum plot coverage	F.A.R.
(1) 400 square yards to 1.00 acre.		%05	8
(2) Above 1:00 acre to 3:00 acres		45%	8
(3) Above 3.00 acres to 7.00 acres .		40%	8
Minimum set backs			

A basement will be allowed as in the case of a flatted factory.

Minimum set backs:

For plots above one acre.
For plots 0.25 acre and above upto 1 acre.
For Plots below 0-25

(c) Service Industries:

Same regulations as for light industries.

	For plot size upto one acre	For plot size above one acre
Front	20 feet	50 feet
Rear	i 5 feet	50 feet
Sides Sides	15 feet on one side and 10 feet on the other.	20 feet
VIII. Institutional Uses*;		
	For plot size upto 2 acres	For plot size above 2 acres
Maximum coverage includ- ing covered parking	33-1/3%	25%
F.A.R. will be determined on the merits of each individual case depending upon the location and the nature of use.	n the merits of each ir	ndiyidual case depend

Aefer para 1 (4) of Motification No. K-12ffk(9)/72JD1 dated 24,12.1976..

63

GOVERNMENT OF INDIA MINISTRY OF WORKS & HOUSING (NIRMAN AURAWAS MANTRALAYA)

No. K-12014(9)/72-UDI. New Delhi, the 24th December, 1976

NOTIFICATION

WHEREAS certain modifications which the Cenaplicable to the Master Plan for Delhi and the Zoning Regulations of Zonal Development Plan for calarged Zone D-1 (Connaught Place and its extension), under Section 11-A of the Delhi Development Act, 1957, mentioned in the manner as prescribed under rule 6 of the Delhi Development Authority (Master Plan and Zonal Development Plan) Rules, 1959 vurse notices No. F.3(256)/72-M.P. dated 9th December 1975 [S.O. 698(E) and S. O. 699(E) Gazette of India Extraordinary Part-II, Section 3, Sub-Section (ii)] for inviting objections and suggestions within a period of 30 days from the date of notices as required by sub-section (3) of Section 11-A of the said Act.

AND WHEREAS the Central Government, after considering the objections and suggestions with regard to the said zoning regulations, have decided to modify the Master Plan and the Zonal Development Plan for Delhi.

NOW, THEREFORE, in exercise of the powers conferred

by Sub-Section (2) of Section 11-A of the said Act, the Central Government hereby makes the following modifications to the Master Plan (Zoning Regulations) and the Zonal Development Plan for enlarged Zone D-1 (Connaught Place and its extension) for Delhi, with effect from the date of publication of this notification in the Gazette of India, namely:—

MODIFICATIONS:

- I. Modifications in the Master Plan (Zoning Regulations):
- (1) In paragraph IV 'Commercial and Retail', sub-para (a) 'Connaught Place Extension, Minto Road, Ranjit Singh Road' occurring on page 60 of the Master Plan for Delhi for the words-
- "(ii) Maximum permissible coverage of 50 per cent on the ground and first floors and 35 per cent on the upper floors has been reduced to 25 per cent and 30 per cent respectively for Connaught Place and its Extension (Notification No. K-12014/9/72-UDI

tte of India	following	
dated 27th April 1974 -S.O. 270(E) Gazette of India	Part II, Section 3, Sub-Section (ii),"-the following	namely:
pril 1974 -S.(on 3, Sub-Sec	words shall be substituted namely:-
dated 27th A	Part II, Secti	words shall b

- "(ii) Maximum floor coverage for all the floors shall be 25 per cent except in the case of hotels where for ground and first floors, an additional coverage of 5 per cent will be permissible."
- (2) On page 61 of the Master Pian for Delhi, above the heading "V. Wholesaling", the following notes shall be inserted, namely—

"Notes:

- (1) For commercial development, including offices, in all areas of Delhi, the maximum ground coverage shall be 25 per cent for all floors except that in the case of hotels and additional coverage of 5 per cent will be permissible on ground and first floors only.
- (2) Parking standards for various types of commercial activities shall be as below:

Type of activity	Total equivalent car space
(a) Irade	1.14 car spaces per 92.9 sq. mts. (1000 sq. ft.) of built up space within the cur-

tilage of the building/basement, and an

Type of activity	Total equivalent car space
·	additional 1.14 car spaces per 92.9 sq mts. (1000 sq. ft.) of built up space within the plot outside the building subject to the condition that 50 per cen of the open space around the building should in any case be left for greenary, landscaping."
(b) Offices, Cinemas & Hotels (5-Star)	1.14 car spaces per 92.9 sq. mts. (1000 sq. ft.) of built up space within the curtilage of the building/basement, and an additional parking, where required, limited to the extent of 1.14 car spaces per 92.9 sq. mts. (1000 sq. ft.) of the built up space, subject to the condition that 50 per cent of the open space around the building should in any case he left
	for greenary/landscaping."

- (3) On pages 60 and 61 of the Master Plan for Delhi, under the heading "IV. Commercial and Retail", the maximum coverages on the ground floor shown against—
- (i) sub-paragraph (c) against District Centres up to 25 acres,

- (ii) sub-paragraph (d) against Community Centres and Retail Centres, and
- (iii) sub-paragraph (e) against Neighbourhood Shopping Centres

shall be limited by the coverage as indicated in Note (1) on page 61 of the Master Plan as amended under item (2) above.

- (4) On page 63 of the Master Plan for Delhi, the foot-note, under heading "VIII. Institutional Use", shall be read as below:
- "F.A.R. will be determined on the merit of each individual case depending upon the location and the nature of use. However, this will be further subject to a height restriction of 24,4 metres (80 feet) where lifts and other necessary services are provided and 13.72 metres (45 feet) if such services are not adequately provided."
- (5) On page 59 of the Master Plan for Delhi, below the table prescribing Gross Residential Density, maximum coverage and maximum F.A.R., after Note (5) the following Note shall be inserted namely:—
- "5A. For all areas in Delhi for residential development on group housing basis, the F.A.R. will be further subject to the restrictions of various heights, as below:—

- (i) a maximum of 36.58 metres (120 feet) in respect of Government point block buildings where overhead water reservoirs (tanks) as well as lifts and other services are to be provided in the build-
- (ii) a maximum of 24.4 metres (80 feet) where lifts and other necessary services are provided, and
- (iii) a maximum of 13.72 metres (45 feet) if such services are not adequately provided.
- (6) At the bottom of the left hand column on page 54 of the Master Plan for Delhi under the heading "5. Provision regarding requirements in use zones, density, coverage, Floor Area Ratio, Setback and other requirements of use zones", the following foot-note shall be added:—
- "Foot-note: All tail/multistoreyed buildings for commercial development over 13.72 metres (45 feet) in height, shall have standby generators for electricity within the buildings."
- II. Modifications in the Zonal Development Plan (enlarged Zone D-1—Connaught Place and its Extension) in cluding Development Control:

(1) Height Restrictions: On pages 8 and 9 in the text of the Zonal Development Plan (enlarged Zone D-1 Connaught Place and its Extension—Metropolitan City Centre of Delhi) for the existing paragraph 7-8 the following paragraph shall be substituted namely:—

"7-8. For the Metropolitan City Centre of Delhi, there is no height restriction for commercial/office buildings, However, the height shall be governed by the F.A.R. applicable and the architectural control, prescribed by the Delhi Urban Art Commission."

(2) Parking Standards: On page 11 in the text of the Zonal Development Plan (Enlarged Zone D-1—Connaught Place and its Extension—Metropolitan City Centre of Delhi), the table stipulating the parking standards, for various type of activities, shall be omitted and the parking standards mentioned in note (2) on page 61 of the Master Plan for Delhi Modification No 1(2) above) shall apply.

K. BISWAS, Director,

DELHI DEVELOPMENT AUTHORITY UNAUTHORIZED COLONIES CELL & ZONE "J", 12th FLOOR, VIKAS MINAR, NEW DELHI-110002

F.20 (11)86/MP/ D-72

Date: 22-3/6

To,

The Vice Chancellor- I/C Indira Gandhi National Open University, Maidan Garhi, New Delhi 110068

Sub: Enhancement of Ground coverage and FAR as per Master plan 2021 at IGNOU Campus.

Ref: Your letter dated 18/10/2015 addressed to VC, DDA.

Sir.

This is with reference to your letter dated 18/10/2015 regarding enhancement of Ground coverage and FAR as per Master Plan 2021 at IGNOU campus. In this regard, I am directed to inform as under:

As per Table 13.6, Development Norms for Education Facilities (Higher Education) of MPD-2021, the following are the norms for universities:-

Sr. No.	Category	Ground Coverage	FAR	<u>Height</u>	Other controls		
4	University Campus including International Education Centre (IEC) – Large campus (10 ha and above) will be divided into following four parts: a) Academic including Administration (45% of total land area)	30%	225	37 m	1. Parking standard ② 1.33 ECS / 100 sq m of floor area. 2. Other controls related to basements etc. are given in the Development Code chapter. 3. Landscape plan to be prepared		
	b) Residential (25% of total land area)	housing shall apply. 2.The land shall be reserved for facilities a per residential norms.		oly. all be ilities as	be prepared.		
	c) Sports and Cultural activities (15%)	10%	15	26 m			
	d) Parks and Landscape (15%)		N. A.				

(Chandu Bhutia) Director (Plg.) UC & J



सायरी शं. 195

निवेशक (योजना) युसी, जे व जी (यू. ई.) डायरो सं0: 53 विनाया: 10.03.202)



F.No. Reg(Admn.)/2021/10427 3rd March, 2021 Dated:

The Additional Commissioner (Plg-I) Delhi Development Authority, 5th Floor, Vikas Minar New Delhi

Ref.: Recommendation of Development Control Norms of Proposed Admin Block and V.C. Residence at IGNOU Campus, Maidan Garhi, New Delhi

Sir.

With reference to above mentioned subject, the O/o SA (RD)-1, CPWD has developed the scheme of proposed Admin Block and V.C. Residence in consultation with client department which consist of Administrative Block (G+5) and V.C. Residence (G+1). The scheme was also approved by the IGNOU authorities. In this regard, it is to state that 150 Acres of land was allotted to IGNOU in two phases i.e. (i) 100 Acres and (ii) 50 Acres.

DDA Technical Committee vide their Minutes of Meeting No. 47 dated 27.04.1987 at Annexure 'A' changed the land-use of 100 Acres from Agriculture to 'Institutional' (Education-IGNOU) and 50 Acres exclusively for plantation, nursery & greenery. DDA Technical Committee also recommend vide Para 6 (d) that "in no case the building shall be above 276 MSL and further subject to that no block within this height shall be more than 26 m in height".

Further fresh NOC for height clearance was obtained from Airport Authority of Incia vide letter No. AAI/RHQ/NR/ATM/NOC/2021/89/374-377 dated 24.02.2021 which is valid up to 22.02.2029 at Annexure-B wherein permissible top elevation in mtrs. above Mean Sea Level (AMSL) is 293.99 mtrs.

In view of above, it is requested to increase height restriction of 276 MSL to 293.99 MSL as per the latest NOC received from Airport Authority of India.

Thanking you,

Yours sincerely,

(Dr. V.B. Negi) Registrar (I/c)

Place clame ant

Enclosure:

1. Annexure A: DDA Technical Committee Minutes of Meeting No. 47 dated 27.04.1987 Annnexure B: AAI Letter No. AAI/RHQ/NR/ATM/NOC/2021/89/374-377 dated 24.02.2021

प्रशासन प्रभाग Administration Division

T +91-11-29532098, 29571402 F +91-11-29532312

न्दिरा गांधी राष्ट्रीय मुक्त विश्वविद्यालय Indira Gandhi National Open University मैदान गढ़ी, नई दिल्ली-110068,मारत | www.hindi.ignou.ac.in

Maidan Garhi, New Delhi-110068, INDIA | www.ignou.ac.in

भारतीय विमानपत्तन प्राधिकरण AIRPORTS AUTHORITY OF INDIA

SAFD/NORTH/B/020921/527750

AAI (RHQ)NR/ATM (NOC/QUQ)/89/374-377

मातिक का नाम एवं पता

OWNERS Name & Address

Dr. M. Shanmugam, Registrar, Indira Gandhi National Open

University

Dr. M. Shanumugam, Registar, IGNOU, Maidan Garhi IGNOU

ROAD South West Delhi Delhi 110068

दिनांक/DATE:

24-02-2021

वैधता/ Valid Up to:

22-02-2029

कॅचाई की अनुमति हेतु अनापत्ति प्रमाण पत्र(एनओसी). No Objection Certificate for Height Clearance

1) यह अनापत्ति प्रमाण पत्र भारतीय विमानपत्तन प्राधिकरण (भाविप्रा) द्वारा प्रदत्त दायित्वों के अनुक्रम तथा सुरक्षित एवं नियमित विमान प्रचालन हेतु भारत सरकार (नागर विमानन मंत्रालय) की अधिसूचना जी. एस. आर. 751 (ई) दिनांक 30 सितम्बर, 2015, जी. एस. आर. 770 (ई) दिनांक 17 दिसंबर 2020 द्वारा संशोधित, के प्रावधानों के अंतर्गत विगालन में स

1. This NOC is issued by Airports Authority of India (AAI) in pursuance of responsibility conferred by and as per the provisions of Govt. of India (Ministry of Civil Aviation) order GSR751 (E) dated 30th Sep.2015 amended by GSR770(E) dated 17th Dec 2020 for safe and Regular Aircraft Operations.

2). इस कार्यालय को निम्नलिखित विवरण के अनुसार प्रस्तावित संरचना के निर्माण पर कोई आपितत नहीं है ।

2. This office has no objection to the construction of the proposed structure as per the following details:

अनापत्ति प्रमाणपत्र आईडी / NOC ID	SAFD/NORTH/B/020921/527750	
आवेदक का नाम / Applicant Name*	Mahesh Kumar Shivhare	
स्थल का पता / Site Address*	Administrative Block at Khasra No 574, Indira Gandhi National Open University CAMPUS MAIDAN GARHI, New Delhi-110068, MAIDAN GARHI, South West Delhi, Delhi	
स्थल के निर्देशांक / Site Coordinates*	28 29 38.84N 77 12 10.56E, 28 29 36.66N 77 12 10.72E, 28 29 39.12N 77 12 14.31E, 28 29 36.86N 77 12 14.40E	
स्थल की ऊँचाई एएमएसएल मीटर में (औसतन समुद्र तल से ऊपर), (जैसा आवेदक द्वारा उपलब्ध कराया गया) / Site Elevation in mtrs AMSL as submitted by Applicant*	259.99 M	
अनुमन्य अधिकतम ऊँचाई एएमएसएल मीटर में (औसतन समुद्र तल से ऊपर)। Permissible Top Elevation in mtrs Above Mean Sca Level(AMSL)	293.99 M	

- * जैसा आवेदक दवारा उपलब्ध कराया गया / As provided by applicant*
- 3) यह अनापत्ति प्रमाण पत्र निम्नलिखित नियम व शर्तों के अधीन है: -
- 3. This NOC is subject to the terms and conditions as given below:

क) आवेदक द्वारा उपलब्ध कराए गए स्थल की ऊँचाई तथा निर्देशांक को, प्रस्तावित संरचना हेतु अनुमन्य अधिकतम ऊँचाई जारी करने के लिए प्रयोग किया गया है। भारतीय विमान पत्तन प्राधिकरण, आवेदक द्वारा उपलब्ध कराये गए स्थल की ऊँचाई तथा निर्देशांक की यथार्थता का ना तो उत्तरदायित्व वहन करता है, और ना ही इनको प्रमाणीकृत करता है। यदि किसी भी स्तर पर यह पता चलता है कि वास्तविक विवरण, आवेदक द्वारा उपलब्ध कराए गए विवरण से भिन्न है, तो यह अनापत्ति प्रमाण पत्र अमान्य माना जाएगा तथा कानूनी कार्यवाही की जाएगी। सम्बंधित विमान क्षेत्र के प्रभारी अधिकारी द्वारा एयरकाफट नियम 1994 (भवन, वृक्षों आदि के कारण अवरोध का विध्वंस) के अधीन कार्यवाही की जायगी।

a. Permissible Top elevation has been issued on the basis of Site coordinates and Site Elevation submitted by Applicant. AAI neither owns the responsibility nor authenticates the correctness of the site coordinates & site elevation provided by the applicant. If at any stage it is established that the actual data is different, this NOC will stand null and void and action will be taken as per law. The officer in-charge of the concerned aerodrome may initiate action under the Aircraft (Demolition NOC will stand null and void and action will be taken as per law. The officer in-charge of the concerned aerodrome may initiate action under the Aircraft (Demolition NOC will stand null and void and action will be taken as per law. The officer in-charge of the concerned aerodrome may initiate action under the Aircraft (Demolition NOC will stand null and void and action will be taken as per law. The officer in-charge of the concerned aerodrome may initiate action under the Aircraft (Demolition NOC will stand null and void and action will be taken as per law.

of Obstruction caused by Buildings and Trees etc.) Rules, 1994",

ख) अनापत्ति प्रमाण पत्र के आवेदन में आवेदक द्वारा उपलब्ध कराए गए स्थल निर्देशांक को सड़क दृश्य मानचित्र और उपग्रह मानचित्र पर अंकित किया गया है जैसा कि अनुलग्नक में दिखाया गया है। आवेदक / मालिक यह सुनिश्चित करे कि अंकित किए गए निर्देशांक उसके स्थल से मेल खाते हैं। किसी भी विसंगति के मामले में, नामित अधिकारी को अनापत्ति प्रमाण पत्र रह करने के लिए अनुरोध किया जाएगा।

b. The Site coordinates as provided by the applicant in the NOC application has been plotted on the street view map and satellite map as shown in ANNEXURE.

Applicant/Owner to ensure that the plotted coordinates corresponds to his/her site. In case of any discrepancy, Designated Officer shall be requested for cancellation

of the NOC.

ग) एयरपोर्ट संचालक या उनके नामित प्रतिनिधि, अनापित प्रमाण पत्र नियमों और शर्तों का अनुपालन सुनिश्चित करने के लिए स्थल (आवेदक या मालिक के साथ पूर्व समन्वय के साथ) का दौरा कर सकते हैं।

c. Airport Operator or his designated representative may visit the site (with prior coordination with applicant or owner) to ensure that NOC terms & conditions are complied with.

घ) संरचना की ऊँचाई (सुपर स्ट्रक्चर सहित) की गणना अनुमन्य अधिकतम ऊँचाई (ए एम एस एल) से स्थल की ऊँचाई को घटाकर की जायेगी | अर्थात, संरचना की अधिकतम ऊँचाई = अनुमन्य अधिकतम ऊँचाई (-) स्थल की ऊँचाई |

d. The Structure height (including any superstructure) shall be calculated by subtracting the Site elevation in AMSL from the Permissible Top Elevation in AMSL i.e. Maximum Structure Height = Permissible Top Elevation minus (-) Site Elevation.



भारतीय विमानपत्तन प्राधिकरण AIRPORTS AUTHORITY OF INDIA

SAFD/NORTH/B/020921/527750

च) अमापत्ति प्रमाण पत्र जारी करना, भारतीय एयरक्राफ्ट एक्ट 1934 . के सैक्शन 9-A तथा इसके अंतर्गत समय-समय पर जारी अधिसूचनाएं तथा एयरक्राफट नियम (1994 भवन, उ वृक्षों आदि के कारण अवरोध का विध्वंस) के अधीन हैं ।

E. The issue of the 'NOC' is further subject to the provisions of Section 9-A of the Indian Aircraft Act, 1934 and any notifications issued there under from time to time including, "The Aircraft (Demolition of Obstruction caused by Buildings and Trees etc.) Rules, 1994".

छ) कोई भी रेडियो/ टीवी एन्टीना, लाइटनिंग अरेस्टर, सीढिया, मुमटी, पानी की टंकी अथवा कोई अन्य वस्तु तथा किसी भी प्रकार के संलग्नक उपस्कर पैरा 2 में उल्लेखित अनुमन्य अधिकतम ऊँचाई से ऊपर नहीं जानी चाहिए ।

f. No radio/TV Antenna, lightening arresters, staircase. Mumty. Overhead water tank or any other object and attachments of fixtures of any kind shall project above the Permissible Top Elevation as indicated in para 2.

ज) विमानक्षेत्र संदर्भ बिंदु के 8 KM के भीतर तेल, बिजली या किसी अन्य ईंघन का उपयोग जो उड़ान संचालन के लिए धुएं का खतरा पैदा नहीं करता है, ही मान्य है। g. Use of oil, electric or any other fuel which does not create smoke hazard for flight operation is obligatory, within 8 KM of the Acrodrome Reference Point

झ) यह प्रमाणपत्र इसके जारी होने की तारीख से 8 साल की अवधि के लिए वैध है। एक बार रिवेलीडेशन की अनुमति दी जा सकती है, बशर्त कि इस तरह का अनुरोध एनओसी की समाप्ति की तारीख से छह महीने के भीतर किया जाए और प्रारंभिक प्रमाणपत्र 8 साल की वैधता अवधि के भीतर प्राप्त किया जाए ।

h. The certificate is valid for a period of 8 years from the date of its issue. One-time revalidation shall be allowed, provided that such request shall be made within six months from the date of expiry of the NOC and commencement certificate is obtained within initial validity period of 8 years.

ट) भवन के निर्माण के दौरान या उसके बाद किसी भी समय स्थल पर ऐसी कोई भी लाइट या लाइटो का संयोजन नहीं लगाया जाएगा जिसकी तीवता, आकृति या रंग के कारण वैमानिक ग्राउन्ड लाइटों के साथ श्रम उत्पन्न हो । विमान के सुरक्षित प्रचालन को प्रभावित करने वाली कोई भी गतिविधि मान्य नहीं होगी।

i. No light or a combination of lights which by reason of its intensity, configuration or colour may cause confusion with the aeronautical ground lights of the Airport shall be installed at the site at any time, during or after the construction of the building. No activity shall be allowed which may affect the safe operations of flights.

ठ) आवेदक द्वारा विमानपत्तन पर या उसके आसपास विमान से उत्पन्न शोर, कंपन या विमान प्रचालन से हुई किसी भी क्षति के विरुद्ध कोई शिकायत/दावा नहीं किया जाएगा । j. The applicant will not complain/claim compensation against aircraft noise, vibrations, damages etc. caused by aircraft operations at or in the vicinity of the airport.

ड) डे मार्किंग तथा सहायक विद्युत आपूर्ति सहित नाइट लाइटिंग (डीजीसीए भारत की वेबसाइट www.dgca.nic.in पर उपलब्ध) नागर विमानन आवश्यकताएं श्रंखला 'बी' पार्ट । सैक्शन-4 के चैप्टर 6 तथा अनुलग्नक 6 में विनिर्दिष्ट दिशानिर्देशों के अनसार उपलब्ध कराई जाएंगी ।

k. Day markings & night lighting with secondary power supply shall be provided as per the guidelines specified in chapter 6 and appendix 6 of Civil Aviation Requirement Series 'B' Part I Section 4, available on DGCA India website: www.dgca.nic.in

ढ) भवन के नक्शे के अनुमोदन सहित अन्य सभी वैधानिक अनापत्ति, संबंधित प्राधिकरणों से लेना आवेदक की जिम्मेदारी होगी, क्योंकि इस ऊँचाई हेतु अनापत्ति प्रमाणपत्र लेने का उद्देश्य सुरक्षित एवं नियमित विमान प्रचालन सुनिश्चित करना है तथा इसे भूमि के स्वामित्व आदि सहित किसी अन्य उद्देश्य/ दावे के लिए दस्तावेज के रूप में प्रयोग नहीं किया जा सकता ।

1. The applicant is responsible to obtain all other statutory clearances from the concerned authorities including the approval of building plans. This NOC for height clearances is only to ensure safe and regular aircraft operations and shall not be used as document for any other purpose/claim whatsoever, including ownership of land etc.

ण) इस अनापत्ति प्रमाणपत्र आईडी का मूल्यांकन Chillarki,I.G.I Airport,Jewar,Rohini Heliport,Safdarjung Airport,Sampla,Sikandrabad विमानक्षेत्रों के संबंध में किया गया है। यह अनापत्ति प्रमाणपत्र भारतीय विमान पत्तन प्राधिकरण के विमानक्षेत्रों और अन्य लाइसेंस प्राप्त सिविल विमानक्षेत्रों, जो जी. एस. आर. 751 (ई) जी. एस. आर. 770 (ई) द्वारा संशोधित के अनुसूची - III, अनुसूची - IV (भाग- I), अनुसूची - IV (भाग- 2; केवल RCS हवाई अड्डे) और अनुसूची- VII में सूचीबद हैं, के लिए जारी किया गया है । m. This NOC ID has been assessed with respect to the Chillarki,I.G.I Airport,Jewar,Rohini Heliport,Safdarjung Airport,Sampla,Sikandrabad Airports. NOC has been issued w.r.t. the AAI Aerodromes and other licensed Civil Aerodromes as listed in Schedule — III, Schedule — IV(Part-I), Schedule- IV (Part-2; RCS Airports Only)

त) यदि स्थल रक्षा विभाग के विमान क्षेत्र के अधिकार क्षेत्र में आता है. जैसा कि जीएसआर 751 (ई) की अनुसूची-V में सूचीबद है, तो आवेदक को रक्षा विभाग से अलग से अनापत्ति प्रमाणपत्र लेना होता है। जीएसआर 751 (ई) जी. एस. आर. 770 (ई) द्वारा संशोधित के नियम 13 के अनुसार. आवेदकों को उन स्थलों के लिये, जो जीएसआर 751 (ई) जी. एस. आर. 770 (ई) द्वारा संशोधित के अनुसूची- IV (भाग -2; आरसीएस हवाई अड्डॉ के अलावा) के रूप में सूचीबद्ध बिना लाइसेंस वाले विमान क्षेत्र के अधिकार क्षेत्र में आता हैं, तो संबंधित राज्य सरकार से भी अनापत्ति प्रमाणपत्र लेने की आवश्यकता है।

n. Applicant needs to seek separate NOC from Defence, if the site lies within the jurisdiction of Defence Aerodromes as listed in Schedule – V of GSR 751 E amended by GSR770(E). As per rule 13 of GSR 751 E amended by GSR770(E), applicants also need to seek NOC from the concerned state government for sites which lies in the jurisdiction of unlicensed aerodromes as listed in Schedule-IV (Part-2; other than RCS airports) of GSR 751 E amended by GSR770(E)

थ) अनापत्ति प्रमाण पत्र (एनओसी) की किसी भी तुटि/व्याख्या की स्थिति में अंगरेजी अनुवाद ही मान्य होगा | o. In case of any discrepancy/interpretation of NOC letter, English version shall be valid.

द) स्थल की ऊँचाई और/या संरचना की ऊँचाई के किसी भी विवाद में अनुमन्य अधिकतम ऊँचाई एएमएसएल में ही मान्य होगी। p. In case of any dispute with respect to site elevation and/or AGL height, Permissible Top Elevation in AMSL shall prevail.

भारतीय विमानपत्तन प्राधिकरण AIRPORTS AUTHORITY OF INDIA

SAFD/NORTH/B/020921/527750

क्षेत्र का नाम / Region Name: उत्तर/NORTH

है. हे. ए. कदीर/K.K.A. KABIR (रिनाम बातावात प्रधान)ह.वे General Manager (ATM) NR

पदनामित अधिकारी/Designated Officer नाम/पदनाम/दिनांक सहित हस्ताक्षर Name/Designation/Sign with date	Airports Authority of India Airports Authority of India Airports Authority of India Airports Authority of India Operational Officer on St. Sward 416, nd fauth-37 Rengpuri, Gurugram Road, N.D37
द्वारा तैयार Prepared by	Lyde 2021 Depark Venna 24.02.2021 Mak(AIM)
द्वारा जांचा गया Verified by	24/2/21 HY: N. H (1/214M)

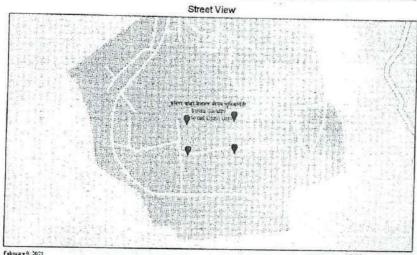
ईमेल आईडी / EMAIL ID : noc_nr@aai.acro

फोन/ Ph: 011-25653551

ANNEXURE/अन्तरनक

Distance From Nearest Airport And Bearing/निकटतम विमानक्षेत्र से दूरी और बीयरिंग

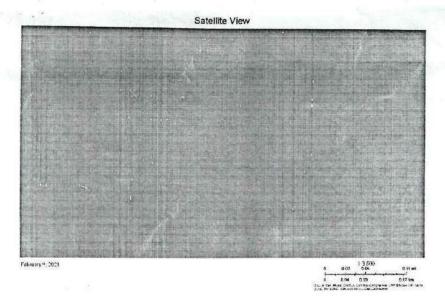
Airport Name/विमानक्षेत्र का नाम	Distance (Moters) from Nearest ARP/ निकटतम विमानक्षेत्र संदर्भ बिंदु से दूरी (मीटर मे)	Bearing(Degree) from Nearest ARP/निकटतम विमानक्षेत्र संदर्भ बिंद् से बीयरिंग (डिग्री		
Chillarki	55032.67	71.98		
I.G.I Airport	12139.47	131.91		
Jewar	52905.75	310.64		
Rohini Heliport	31892.05	152.67		
Safdarjung Airport	10008.15	180.58		
Sampla	52042.49	132.95		
Sikandrabad	50637.21	281.49		
NOCID	SAFD/NORTH/B/020921/527750			



February 9, 2021



भारतीय विमानपत्तन प्राधिकरण AIRPORTS AUTHORITY OF INDIA SAFD/NORTH/B/020921/527750



MPD-2021 modified upto 31/12/2020

Table 13.5: Planning Norms and Standards for Education Facilities (Higher Education)

Sl. No.	Category	Pop./ unit (approx.)	Plot Area
1	Vocational Training Centre(ITI/ Polytechnic /	5.0 lakh	0.4 ha
	Vocational Training Institute/ Management		
	Institute/ Teacher Training Institute etc.), Research and Development centre		
2	General College	5.0 lakh	As per UGC norms
			l * I
3	Professional College	5.0 lakh	As per the AICTE
	(Technical)		norms.
4	University Campus including International Education	4 sites in	Upto 20.0 ha
	Centre (IEC) - Large campus (10 ha and above) will	urban	
	be divided into following four parts:	extension.	
	a) Academic including Administration (45% of total		
	land area).		
	b) Residential (25% of total land area).		
	c) Sports and Cultural activities (15% of total land		
	area).		
	d) Parks and Landscape (15% of total land area).		

Upto 10% variation in plot size is permitted.

Table 13.6: Development Controls for Education Facilities (Higher Education)

Sl.		M	aximum		
No.	Category	Ground	FAR	Height	Other Controls
NO.		Coverage			
1	Vocational Training Centre	35%	1[225]	37 m	1. ² [Upto 30% of max.
	(ITI/Polytechnic /				permissible FAR can be
	Vocational/ Training				used for hostel
	Institute/ Management				accommodation for the
	Institute/ Teacher Training				students.]
	Institutes etc.) / Research				2 Davidor a standard @ 1 22
	and Development centre.				2. Parking standard @ 1.33
2	General College				ECS / 100 sq m of floor area. The areas
	deficial college				earmarked for parking if
3	Professional College				misused liable to be
	(Technical)				municipalized / taken
	(Teemieur)				over by the authority.
					3. Other controls related to
					basements etc. are given
					in the Development Code
					chapter.

¹⁻² Modified vide S.O. 2895(E) dated 23-09-2013

MPD-2021 modified upto 31/12/2020

Cl		N	laximun	n	
Sl. No.	Category	Ground Coverage	FAR	Height	Other Controls
4	University Campus including International Education Centre (IEC) – Large campus (10 ha and above) will be divided into following four parts: a) Academic including Administration (45% of total land area) b) Residential (25% of total	30%		or group	 Parking standard @ 1.33 ECS / 100 sq m of floor area. Other controls related to basements etc. are given in the Development Code chapter. Landscape plan to be prepared.
	land area)	2. The lan for fa	shall ap d shall be cilities tial norm	e reserved as per	
	c) Sports and Cultural activities (15%)	10%	15	26 m	
	d) Parks and Landscape (15%)		N. A.		
2[5	College				
	i. In case of old colleges plot will be divided as follows: Area per college: 4.0 ha a. College				orms for academic college al will be same as S. No. 4

 $^{^{1}}$ Modified vide S.O. 2895(E) dated 23-09-2013 2 Added vide S.O. 1215(E) dated 13-05-2013

[Agenda for Technical Committee]

ITEM NO. ___:2021

SUBJECT: Planning permission for Petrol Pump/CNG station on Private Land Khasra No. 65/11/2(0-12), 12/2(3-19), (65/11/2 & 65/12/2), village – Bakhtawarpur, Taluka – Alipur, District North, Delhi in view of notified regulations dated 08.03.2019.

[File No. PLG/MP/0002/2021/F-7/-O/o ADDL. COMMR(PLG-PROJ MPMR)]

1.0 BACKGROUND

- 1.1 Delhi Development Authority vide S.O. 1244 dated 08.03.2019 notified 'Regulations for setting up of Fuel Stations on Privately owned Lands in National Capital Territory of Delhi'.
- 1.2 A File bearing no. F.13(24)2019/NOC/Pvt.Land was received from Director (CL), DDA vide which application of Sh. Vishal Chauhan for grant of NOC for setting up Petrol Pump/CNG station on Private Land Khasra No. 65/11/2(0-12), 12/2(3-19), (65/11/2 & 65/12/2), village Bakhtawarpur, Taluka Alipur, District North, Delhi was received.
- 1.3 Commercial Lands Branch issued Modalities for processing of applications seeking NOC for setting up of Petrol Pump on private land in December 2019.
- 1.4 Master Plan & Development Control (MP&DC) Section, Planning Department vide note dated 20.02.2020 conveyed that cases received from CL Branch shall be examined in Planning file and these cases shall be put up in the Technical Committee (T.C.) Meeting for approval of planning permission. The decision of T.C. will be communicated to CL Branch for further necessary action. (Annexure-A)

2.0 EXAMINATION

- 2.1 Proposed site is situated at Hiranki Road on Khasra No. 65/11/2(0-12), 12/2(3-19), (65/11/2 & 65/12/2), having ROW of 30.62 m (100.48 ft) as per Revenue Deptt. Survey Report (Annexure-B), situated in Bakhtawarpur Village on main Bakhtawarpur-Burari road, Delhi-110036.
- 2.2 A Site Inspection and Survey was conducted by Planning Department on 12.11.2020 in order to scrutinize the application submitted by the applicant as per planning parameters laid down in Gazette Notification S.O. 1244 dated 08.03.2019 in continuation to the documents such as site located on ZDP of Zone P-II by applicant, PESO approval (along with approved drawing), etc. enclosed in the file received from CL branch. (Annexure-C)
- 2.3 Based on the above, the matter was examined and following are the observations:

		Si	tatus	
S.No	Planning Parameters	As per information furnished by applicant	As per examination by Planning Department, DDA	Remarks
1	Land use Details	of the site		
а	Planning Zone in which the site falls	-	P-II	-
b	Land use as per MPD- 2021/ Zonal Development Plan	-	Residential/ Governmen t	ZDP of Zone P-II showing the location. (Annexure-D)
С	Whether site lies in Urban area or Rural area	-	Urban	Village Bakhtawarpur declared 'Urban' as per S.O. 3302(E), Dept. of Urban Development, GNCTD vide notification no. F7(128)/DLB/2019/000580156/1460 0-15 dt. 20.11.2019 (Annexure-E)
d	Whether in prohibited Zone	No	No	•
е	Whether in Green Belt	No	No	-
f	Whether part of approved Layout plan by Government/DD A	-	No	-
g	Whether Site falls in Land Pooling Zone	-	No	As per MPD-2021, Annexure 4.0(I),
h	Name of Land Pooling Zone & Sector number	-	N/A	VillBakhtawarpur falls under LDRA village in urban extension which is not a Land Pooling village.
i	Undertaking for participation in Land Policy	•	N/A	(Annexure-F)
2		•	Plot Details	
а	Category of Fuel Station – CNG/ CNG Mother Station/ Petrol/ EVC	CNG, Petrol Pump & EVC	CNG, Petrol Pump	Lol from IOCL dated 15.03.2021 (Annexure- G) As per the minutes of 7th TC meeting held on 05.10.2020, "EV charging may not be considered in the proposal till the norms are formulated and notified."
b	Proportion & Location of CNG & EVC earmarked in the map		-	-

С	Area of plot (in sq. m)	1080 Sqm.	1080 Sqm.	(As per PESO drawing in the file received from CL branch)
d	Plot Dimensions (in Metre) - Front - Back - Left - Right	Front- 30 m Back- 30 m Left- 36 m Right- 36 m	36 m 36 m 30 m 30 m	(As per PESO drawing in the file received from CL branch)
е	Whether Plot frontage is at least 30 m, if not what is it?	Yes	Yes	(As per PESO drawing in the file received from CL branch)
f	Width of land left between existing RoW & proposed RoW to be maintained as Green (except entry & exit)	8 m	8.04 m	(As per PESO drawing in the file received from CL branch)
9	Area of land left for Green/ parking, if Plot size is more than 1485 sq m	-	N/A	-
h	Site plan showing ingress & egress points	-	Yes	(As per PESO drawing in the file received from CL branch)
3		1	Road/ Approac	h details
а	Whether the Site lies on National Highway	-	No	-
b	Proposed RoW (as per notified ZDP)	-	Not a Master Plan / Zonal Plan existing / proposed Road	As per S.O. 1244(E) 3.0 i) It shall be located on Master Plan / Zonal Plan existing / proposed roads of minimum 30-meter right of way (as per Master Plan / PWD / MCD / Revenue records).
С	Existing road width in front of the plot	100 ft. (30.48 m)	30.50 m	30.50 m proposed RoW (8.50 m metalled road) (As per Site survey report) As per document (sizra map from revenue dept.) submitted by applicant, the RoW is 100.48 ft (30.62m). (Annexure- B as above)
4		Distance	of site from n	earest intersection
а	From minor road having RoW less than 30m	·	35.50 m	Less than 50 m, which is NOT in conformity with the provisions stipulated in Regulations, dated 08.03.2019. Applicant has claimed the minor road is a dead end and has submitted google map image. (Annexure- H)

b	From major road having RoW more than 30m	- T	600m (Approx.)	More than 100 m, which is in conformity with the provisions stipulated in Regulations, dated 08.03.2019.
5	Distan	ce of site fr	om the nearest fu	uel station of same category.
а	Divided carriageway - Same side of road - Opposite side of road	-	N/A	-
b	Undivided Carriageway - Same side of road - Opposite side of road	-		1000 m, which is in conformity with the ons stipulated in Regulations, dated 08.03.2019.
6		Approvals	s/NOC taken from	n other Authorities
а	Approval from PESO	-	Yes	To be verified by CL branch
b	NOC from Traffic Police	-	Not submitted	As per minutes of 7th TC Meeting held or 05.10.2020, "Traffic Police NOC may be allowed to be submitted before the issuance of final letter from Land Disposal Section of DDA.
С	Approval from NHAI (if applicable)		Not applicable	-
d	Any other approval/ NOC (if taken)	•	-	-
7	Current Status of Site	7	Vacant Land	As per Site Survey Report, the site is Vacant.
8	Any other information/ detail furnished	-	-	Undertaking w.r.t 'temporary permission of five years or till the layout plan is prepared (whichever is earlier)'submitted in compliance of S. No. 6 of Minutes of 4th TC dated 14.08.2020. (Annexure-I)

In view of para 2.0 above, the proposal for planning permission for use of privately owned land for setting up of Petrol Pump/ CNG station is placed before the Technical Committee for its decision.

4.0 RECOMMENDATION

The proposal as contained in para 3.0 above is placed before the Technical Committee for its decision.

Plg. Asst./
(Narela Project)

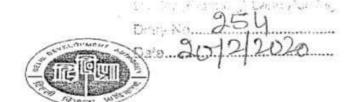
Asst. Dir (Plg.)/
(Narela Project)

Director (Plg.)/
(Narela Project)

Addl. Commr. (Plg.)/
(Narela Project)

-86/c-

Annexure A



DELHI DEVELOPMENT AUTHORITY

MASTER PLAN SECTION

6th Floor, VikasMinar

I.P. Estate, New Delhi – 110002

No. F.7(23)67/MP/Pt-I/Vol.-II 81

Dated: 20.02.2020

Sub:- Processing of cases of fuel stations on privately owned land forwarded by Commercial land branch in planning department.

The regulations for setting up of fuel stations on privately owned lands in Govt. of NCT of Delhi were notified vide S.O. No. 1244(E) dated 08.03.2019 under Sub-section (1) of section 57 of DD Act 1957.

In pursuance of the notification, modalities for processing of application in the form of office order was issued on 06.12.2019 under the signature of Pr. Commissioner (Land Disposal). In Para 4 & 5 of the said modalities it is mentioned that Planning Deptt. shall examine the terms of conformity of the proposed land/plot w.r.t. prescribed conditions of regulations 1, 2 & 3 of the notification and issue NOC/clearance.

In this regard, it has been decided that the cases received from C.L. branch shall be examined in planning file by the all the planning unit as per the details provided in application Performa (Annexure 'A' of modalities) and the conditions mentioned in notified regulation. In case of any deficiency, the same shall be completed by the concerned department of DDA. Thereafter, these cases shall be put up in the Technical Committee meeting for approval / planning permission and the decision of the T.C. will be communicated to C.L. Branch for further necessary action. A copy of the regulations modalities and conversion charges are enclosed for ready reference.

This issue with the approval of Commissioner (Plg.).

Encl.:- As above

डप निर्वशक (यो०) लेक पुर डायरी रां०... 190 दिनांग 21:02:2020

(Shikha Bhargava)

Dy. Director (Plg.) MP

Copy to :-

- 1. Addl Commr. (Plg.) I/III/II/Projects.
- 2. Director (Plg.) Land Pooling & Zone K-I/L/N
- -3. Director (Plg.)MP
- 4. Director (Plg.) UTTIPEC
- 5. Director (Plg.)AP-II
- 6. Director (Plg:AP-III
- 7. Director (Plg.)E & O
- 8. Director (Plg.) UC & Zone'J'
- Director (Plg.)MPMR & NCR
- 10. Director (Plg.) Co-ordination
- 11. Director (Building)

Copy for information to:-

- 1. Principal Commissioner, Land Disposal.
- 2. Addl. Chief Architect, VC office, DDA.

DD (PS) LP-I
DD (III) CP-II

Copy do:

- fu rialto

30mai usi weri 9909 Som/AP (110 16 202) का किवल्पाकात विभा भामा । पत्र के भाम वस्तावरणं a 29 HZT TO 65/11/2 0 65/12 and 1820 of an Hazer n' E) 29424 TO 65/12/11 3915 TO 8/1970-71 (construction of Road) on Take उताहा गहरा हर्ने भी (अवाई क्या कार्या साथ सम्मार्ट) 342 and 215 nearni PWD. an creat Brian El 201421 00 65/12/2 on HIMD WIT 215 BINEWISOT इड ही की लाजिकार 100. 48 ही हिम्म पेक ही

Alm usenet invalger and

D. 0.13 [21

Tempor Forward the report to concern person se

Teh CAP)

149356/2021/AD(PLG-NARELA PROJECTS) खतौनी चकबन्दी

Hage Accided the Had Bast No. So This il Tell Dist. D	8
नन्दर खेवर Khewat No. Khewat No. No. In the spend of Bhoomidate with detail No. In the spend of Asammi with detail No. In the spend of	
96/2 170 11(0) 15(0) (5) (5) (5) (5) (5) (5) (5) (5) (5) (5	
91/ min of march maring 31 mor & 12)

AWARD NO. 6/1970-7/

Name of the Village;

BAKHTAWARPUR

Nature of acquisition:

PERMANENT

Purpose of acquisition:

CONSTRUCTION OF ROAD

AWARD

These are proceedings for determination of sation u/s llof the Land Acquisition Act. The land s village Bakhtawarpur measuring 26 bighas was notified of the Land Acquisition Act vide notification No.F.15(1) 66-L&H(iii) dated 30.5.69 for a public purpose namely, for Construction of Road. Provisions of sub-section (1) of section 17 of the said Act were also made applicable to area and hence the interested persons were not given ay opportunity to fire their objections w/s 5-A. The Delhi Administration issued a declaration u/s 6 of the said _ct for the acquisition of above mentioned area vide notification No.F.15(190)/55-L&H(iv) dated 30.5.69. In pursuame of the above declaration u/s 6, notices u/s 9 & 10 of the said act were issued to all the persons interested in the landnow under acquisition. The claims filed by the claimants are discussed hereafter under the heading 'CLAIMS'.

MEASUREMENT

but 12 has been found as 36 bighas 15 biswas at the time of measurement made bythe field staff. The increase of 15 biswas is due to wrong measurement at the time of publication of notification u/s 4 & 6. Out of this area Khasra Nos.

104/1 & 108/1 are owned by the District Board and are under (0-13) (4-36) the possession of Corporation as per revenue record. The area now under acquisition is also being acquired for the use of Corporation. Hence this area shall not be acquired and necessary adjustment will be made by the department concerned on its own level. Thus the actual area to be acquireddam comes to 31 bighas 16 biswas.

CLASSIFICATION OF LAND

CLASSIFICATION OF LAND

The details of khasra Nos. in form 7-A have been prepared under para 55 of the Financial Commissioner's order No.28 which are as under:-

44	The A Late			
The second secon	17/1 25/1	0	06 00	Abpash.
45	21/2	.1	12 1	-do-
52	1/1/2	11	03	-do-
	2/1		19 03	-do- -do-
	9/1		03	-do- -do-
	il/i	0	03	-do-
	12/2	2	02	Ghair Abpash.
and the		2 2		Abpash.
	26	O	04	G.M.Chah
65	2/1/2	0	11	Rosli.
	3/2/1	Less		-do- swa.
		0,	13	Abpash
	9/2/1	The second second second second		Rosli. Banjar Jadid.
		Ō	. 16	Ghair Abpash.
		CAN DE NOVEMBER 2		Abpash.
	19/1	ő	04	Ghair Abpash. Abpash.
\$ 14 m	23/1/2		10	_do_
72	3/1	*, 1	401	Ghair Abpash.
		CHARLES TO BE TO SERVICE OF THE		Abpash.
	18/1	*1	00	-do- -do-
105/1 (K h.	No.)	Ö.	07	G. M.Sarak.
107/1/1		0	oi,	G.M.Gitwar.
107/4/1 -	A Carlo Companion Common Commo	0 -	04	G.M.Rasta.
119/1		1	06	G.M.Firni
Rect.No.	20 100/1			
	101/1	ŏ	04	G M Gadhejat Kr G M Gitwar
		0	03	G.M.Gitwar.
	109/1/1 1	Survey Market St.		
	109/2/1	0	03	G.M.Gitwar.
	111/1		s than h	
1	Total:	31	16	-t-owa
1	Dia	¥ .		
	100	Jan St.	The state of	
THE PARTY OF THE P	52 65 72 105/1(Kh. 107/1/1 107/4/1 119/1	52 1/1/2 2/1 9/1 10/1 11/1 12/2 19/2 22/2 26 65 2/1/2 2/2/2 3/2/1 8/1/1 9/1/2 9/2/1 12/1 13/1/1 13/1/1 13/1/2 19/1 23/1/2 72 3/1 8/1 13/1 105/1(Kh.No.) 107/1/1 107/4/1 119/1 Rect.No.120 100/1 101/1 103/1 109/1/1 109/2/1 110/2/1	58	52 11/1/2

The land owners have not raised any objection regarding the measurement and classification of land. At present there is no other alternative left with me except to agree with the measurement and classification pro-posed by the Naib-Tehsildar (LA), on the basis of entries of Khasra Girdawari and other relevant record. At the time of publication of notification u/s 4, the classification of land is as under:-

Kind of Land.	Area
	BDs.Bis.
Abpash X16	18-16
Ghair Abpash	5-19
Rosli	2-08
Banjar Jadid	1-03
G.M.Chah	0-04
G.M.Gitwar	0-16
G.M. Gadhe Khad	0-13
G.M.Sarak	0-07
G.M.Rasta	0-04
G.M.Firni	1-06
A 9M et 41 MT	31-16

POSSESSION: - The possession of an area measuring 31 bighas 10 biswas out of the area now under acquisition has already been taken by the department concerned on 19.12.69. The possession of an area measuring 6 biswas was not given as some constructi

CLAIMS.

REMARKS CLAIM

has been made over it by the interested persons.

n.Sh Khacheru etc.

Demand compensation @ Rs.30/- per sq.yd.

Failed to produce any evidence in support of their claim. Hence the compensation shall be fixed accord to facts and figures collected from the revenue record.

2. Sh. Chandgi etc.

at S.No.I.

-do-

3. Sh. Mange etc.

As at S.No.I.

-do-

4. Sh. Lachhman s/o Data Ram

-do-

As at S.No.I.

5. Sh. Nihalu etc.

-do-

As at S.No.I.

6. Sh. Daya Chand s/o Har Dutt.

Demands compensation w Rs. 8000/- per acre.

-4-

7. 3h. Deep Chand s/o Surji

Demands Rs.4000/- for the boundary As at S.No.I. wall and Rs.1000/- for the trees.

8. Sh. Shiv Lal s/o Ratt Ram.

As at S.No.6.

-do-

9. Sh. Molar s/o Ganga Sahai.

Demands compensation @ Rs.60000/per acre for Kh.No.44/17 & Rs.30/per sq.yd. for Khasra No.120/110. -do-

10. Sh.Sita Ram s/o Jalshi Ram:

Demands compensation@ Rs. 60000/- per acres.

-do-

11. Sh. Subh Ram s/o Jaishi Ram:

As at S. No.10

-do-

12. Sh. Asha Ram s/o Jaishi Ram through his brother Subh Ram.

. As at S.No.10

-do-

13. Sh. Shiv Narain s/o Bhartu.

Demands compensation @ Rs. 80,000/- per acres.

-do-

14. Sh. Ram Narain s/o Juhar Singh:

As at S.No.13

-do-

15. Sh. Nand Ram etc.

Demands compensation @ Rs. 10,000/- per acres.

-do-

16. Sh. Har Narain s/o Juhar Singh:

As at S.No.13.

-do-

17. Sh. Mahender Singh s/o Jage:

As at S.No.13.

-do-

18. Sh. Jai Chand s/o Jaishi Ram:

Demands compensation @ Rs. 80000/per acres for the land and Rs. 4000/for the boundary wall.

-do-

19. Sh. Phool Singh s/o Tek Chand.

As at S.No.I.

-do-

20. Sh. Manji s/o Data Ram:

Demands Rs. 25000/- for the land & Rs. 5000/- for the boundary wall & Rs. 5000/- for the trees.

-do-

MARKET-VALUE

Except Khasra No.s 65/2/1, 65/2/2 & 65/9/1 whole of

-5-

the remaining area under acquisition is governed under the Delhi Land Reforms Act, 1954 and cannot be used for purposes other than agriculture without the prior sanction of the prescribed authority.

The land now under acquisition is situated in the form of narrow strip from south to north and a portion of it is abutting on the pucca road which takes off from Alipur as well as the Firni of the village abadi. Abpash, G.Abpash and Banjar Jadid areats of the same quality. Area abutting on the pucca road and circular road is very close to Abadi Deh and is more valueable than the area which is away from it. If whole of the area is assessed at flat rate than it will be a heart burning factor for those whose land is near to abadi deh. In order to assess the proper market value of the area to the fill satisfaction of the interested persons it is divided into the following blocks, according to lits location, as under: #

BLOCK No.1: Area abutting on the pucca road running from Alipur to Palla and village circular road comprising of the following Kn.Nos. is included in this block.

Rect. No.44, Killa Nos. 17/1, 25/1, Rect.No.45, Killa No.21/2, Khasra No. 107/1/1, Rect. No.120, Killa Nos. 101/1 103/1, 104/1, 109/2/1 & 110/1:

Totaarea: 3 bighas 14 Biswas.

BLOCK No.III - Area away from the circular road as well as pueca road comprising of the following Khasra Nos. is included in this block.

Rect No.52, Killa Nos. 1/1/2, 1/2/2, 2/1, 9/1, 10/1 11/1, 12/2, 19/2, 22/2, 26 Rect. No.65, Killa Nos. 2/1/2, 2/2/2, 8/1/1, 9/1/2, 9/2/2, 12/1, 13/1/1, 18/1/2, 19/1, 23/1/2, Rect. No.72, Killa Nos. 3/1, 8/1, 13/1, 18/1.

Total Area: 25 Bighas 12 Biswas.

Khasra Nos. 105/1 under G.M.Sarak, 107/4/1 under (0-7) (0-4).

G.M.Rasta, 119/1 under Firni & 120/100/1 under Gadhejat (1-6) total measuring 2 bighas 10 biswas owned by Geon Sabhaare being used for common purposes. Hence no c

76

0/# Acre

being used for common purposes. Hence no compensation is to be paid for these Khasra Nos. and have also not been included in any of the above mentioned blocks.

In calculating the amount of compensation to be awarded, certain points as mentioned u/s 23(1) of the L.A.Act are to be kept in view. In order to determine the market value, many other factors enter into reckoning which are also necessary, for instance, the sale transactions in the village concerned, nearness of the land to any pucca road, rise and fall in prices due to its demand in the market and the market value of the land previously acquired in the village concerned

Land has already been acquired in this village vide awards mentioned in the below statement.

s.No.	Award No.	Date of no tion u/s 4	AND PARTY OF THE P	Price assessed per bigha.
1.1	832	28.6.57	Chahl G.Mumki p	Rs. 1500/- Act Rs. 280/- Act
2.	832-A(Suppl)	=do-	Chahi G Mumkin	Rs.1700/# Acr Rs. 280/- Acr
3.	1036	22.2.60	#1Rs: 700/-	per_bigha.
4.	1976	*9.3.65	Rs. 800/-	per bigha.
5.	2091 / 1	16.1.68	rRs • 400 /- (Banjar	

The above table shows that area acquired under award No.2091 Rs. 400/- per bigha is Banjar Qadim and is far off From the area now under acquisition. Hence the price of land fixed at that time cannot be taken into consideration for fixing the price of land now under acquisition. Under award No.1036 area measuring 2 bighas adjacent to village circular toad was acquired @ Rs. 700/- per bigha which was enhanced to Rs. 1000/- per bigha by the A.D.J. vide his judgment dated 4.4.62 in L.A. Case No. 288/61-RameshwarDass & Others Vs. Union of India. It can now safely be said that the price adjacent to village circular road was assessed atks. 1000/per bighaon 22.2.60 by the A.D.J.

Area measuring 7 biswas abutting on the pucca road was sold vide registered deed dated 7.1.69 for Rs.500/- an average price per bigha comes to Rs. 1428.57 but the area is very small and cannot be used for agricultural purposes in any way. On the other hand it can safely be presumed that the area must have been sold for residential purposes and the price of any land for such purposes is bound to be more than the price of land sold for agricultural purposes. It cannot be denied that the price of land placed in block No.I should be less than Rs. 1428/- per bigha in any case.

Area measuring 76 Bighas 3 biswas was sold vide registered deed dated 22.8.68 for Rs. 20,000/- and the average price per bigha comes to Rs. 919.24. This is the latest transaction in this village and the area involved is also not far off from the area now under acquisition and placedin block No.II. The material date for fixing the price of land now under acquisition is 30.5.69 and the above mentioned area was sold on 22.8.68. The price of land now placed in block No.II can easily be fixed round about Rs. 920/- per bigha.

In view of the above discussion I think that

Rs. 1200/- & Rs. 920/- per bigha is the fair and reasonable pr

for the land now placed in blocks No.I & II respectively.

I assess the same.

TREES: WELLS & OTHER STRUCTURES:

TREES:- There are several scattered trees over the land now under acquisition which can only be used as fuel wood. The tendency of the interested persons is to remove all trees even after the fixation of price. In order to safeguard the public interest and not to keep the interested persons in any doubt it is quite reasonable that the interested persons should be given opportunity either to remove these trees or to receive the compensation. The Naib-Tehsildar(LA) has reported regarding every detail of these trees. I also have no reason to differ with the report of the Naib Tehsildar(LA) and, therefore assess all these trees as under:-

S.No. Khasra No. Kind & Number Weight in Rate per Total of trees. quintal quintal Price.

1. 52/22/2 Kikar 1 1 5/- 5-00

-8-

2.	72/3/1	Frash	5	20		5/-	100.00
3.	72/8/1	Frash	20	60		5/-	300.00
4.	120/101/1	Kikar Sirash	1	1	X	5 /- 5/- Tota	5.00 5.00 1: 415.00

In case the interested persons will desire to have the compensation thy will have to apply in writing to this effect that no tree has so far been removed from the site and the compensation shall be paid after verification from the Naib Tehsilar(LA) concerned, failing which they will be at liberty to remove them within 30 days from the announcement of the award and nothing shall be paid to them.

WELLS: There are two wells over the land now under acquisitionin Khasra No.62/26 & 72/3 and the former is in good condition as compared with the later. The Naib Tehsildar (LA) has proposed Rs. 800/- & Rs. 600/-respectively for these wells. In the absence of any other evidence I have no other alternative left with me except to agree with the proposed value by Naib-Tehsildar (LA). Hence I also assess Rs. 800/- & Rs. 600/-for wells situated in Khasra Nos. 52/26 & 72/3 respectively.

OTHER STRUCTURES: There are boundary walls in Khasra Nos. 120/101/1 & 120/9/2/1 which have been constructed after the

shall be assessed for these boundary walls. On the other hand the interested persons will be at liberty to remove the material within 30 days from the announcement of the award.

MAUFI AND JAGIR:- There is no Maufi and Jagir over the land now under acquisition.

publication of notification u/s 4. Hence no compensation

APPORTIONMENT: The interested persons will be paid compensation according to the latest entries in the revenue record of the land nowunder acquisition. In use of any dispute the payment shall be made after any amicable settlement between the parties concerned failing which the matter shall be referred to the competent court for adjudication.

LAND REVENUE DEDUCTION: - Khalsa amount of reduction from the land revenue dues on account of land acquired works out to

. Tun

There will be deduction of this amount from the Khalsa Rent Roll of the village concerned w.e.f. taking over the possession.

IN TERES T As mentioned above the possession of an a area measuring 31 bighas 10 biswas has already been taken by the department concerned out of whole of the area wow under acquisition on 19.12.69 and payment of compensation is likely to be made on 19.3.70. Hence the interested persons of above mentioned area will be entitled to have interest @ Rx 6% per annum for the period mentioned above i.e. 19.12.69 to 18.2.70.

The aforesaid land will vest in the government free from all encumbrances from taking over the possession. Subject to above remarks, the award is summarised

- 200	The bearing	Cape In Sec.	12.414.5	200
aS	1 - 1 - 1 - 1 - 1 - 1 - 1 - 1 - 1 - 1 -	CONTRACTOR	100	262-676
100	3377	00		200

		10 14 3 15 15 15 15 15 15 15 15 15 15 15 15 15	SALE OF SALES	1100	The state of the s	The second seconds	2000年代第二屆中國第二個	The state of the s	T.C.	4,44	
20	CENTOL SECON	A STATE OF THE STA		Transition of		CTT 49 7 13	O	1 - 1 - 1 - 1 - 1 - 1 - 1 - 1 - 1 - 1 -		AND A SHAPE OF THE PARTY OF	是一个。
0	w 1	PH 1			SIM Mes	SATTA	8	Santa Sheet Ville	Commence of the		一种主题
	2 2 2 2 2 2 2 2 2 2 2 2 2 2 2 2 2 2 2 2	Combe	II S H DIL	A STATE OF THE PARTY OF THE PAR	and mes is of bl bigha.	A COMPANY		20 00 00 00 00		1,316,47,57,52	
10		Statement Statement	2011年10日 10日 10日 10日 10日 10日 10日 10日 10日 10日	SHEET AND THE PARTY.	a of DI	OCK		Market San	Salar Lynn,	The second second	14.00
1		The state of the state of	hac I	1. 透影 G 知 6 8 5 4 7 8 7	· · · · · · · · · · · · · · · · · · ·	en-Chambon College	The Bull of the Control	A CONTRACTOR OF THE PARTY OF TH	SERVICE OF STREET		140.00
	3.7	2 DIE			1. 100 100 100 100 100 100 100 100 100 1	5-14 March 12 Mar	被数据的数据的	Section 1	1126 Vot. 11 C. 1	1 9 1 10 1 1 1 1 1	
	The state of the s	CONTRACTOR OF THE PARTY OF THE	1000	DOT	6 2 2 4 2	2.3 (0.70)	的指於非常的物質的	The second second	The state of the s		
W	15 10 to 10	a he	LZUU/				(1) EXTENSES Y 15 EX	Action to a property	The state of the s	Control of the San	M 5 5 5 5 5 5 5 5 5 5 5 5 5 5 5 5 5 5 5
	5 - 17 - 17 - 17 - 17 - 17 - 17 - 17 - 1	Section 1	Section Company Control	THE RESERVE TO SERVE THE RESERVE TO SERVE THE RESERVE	(1) 11 11 11 11 11 11 11 11 11 11 11 11 1	1 4 4 4 15 47 1900	100	The state of the s	The state of the s	Part of the State	A . AA

Rs.23,552.00 Compensation of land measuring 25 bighas 12 biswas of block No.II @ Rs. 920/- per bigha.

Compensation of land measuring 2 bighas 10 biswas used for 3.

common purposes.

Compensation for thees. 4.

Compensation for wells 5.

15% for compulsory acquisition. 6.

Interest @ 6% per annum w.e.f. 19.12.69 to 18.3.70 (33852.55) 7.

_ N I L _

415.00 Rs.

Rs. 1,400.00

Ps. 4,471.05

507.79 Rs.


T o tal

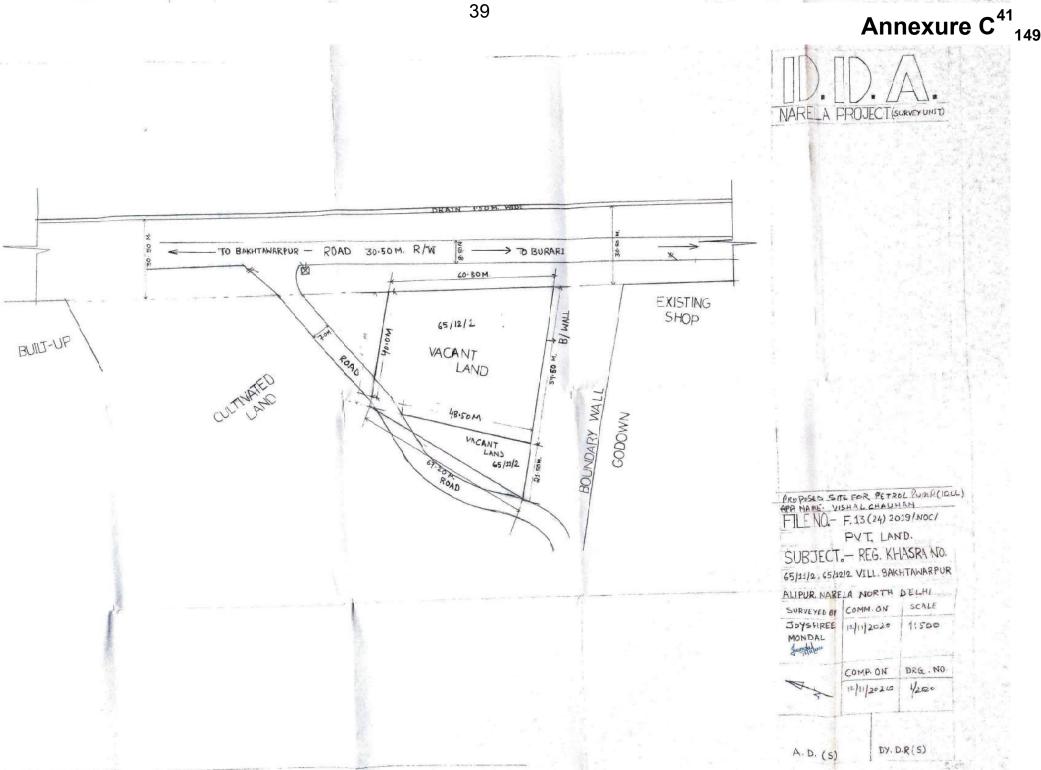
Land Acquisition Collector(N)D

Forwarded to the Collector, Delhi, for information.

Mu (K.H.Jdshi)

Land Acquisition Collector(N) De





42

149356/2021/AD(PLG-NARELA PROJECTS)



भारत सरकार /Government of India वाणिज्य और उद्योग मंत्राकाय/Ministry of Commerce & Industry पेट्रोलियम तथा विस्फोटक स्रक्षा संगठन //Petroleum & Explosives Safety Organisation (PESO) हाल संख्या 502 एवं 507, लेवल-5, ब्लाक ॥, पुराला सी.जी.ओ. काम्प्लेक्स, एल.एच.4 फरीदाबाद-121001

Hall No. 502 & 507, Level 5, Block B, Old CGO Complex, NH-4, Faridabad - 121001

इमेल/E-mail : jtccefaridabad@explosives.gov.in द्रामाप/Phone/Fax No : 0129 - 2410734, 2410732

दि/Dated : 21/08/2020

पूर्व अनुमोदन सं/Prior Approval No : A/G/NC/DL/07/131 (G68844)

सेवा में/То,

M/s. Indian Oil Corporation Limited, 2ND FLOOR, WORLD TRADE CENTRE,, BABAR ROAD, CONNAUGHT PLACE DELHI, DELHI Taluka: BADARPUR, District: DELHI State: Delhi

विषय /Sub : Khasra No, 65/11/2, 12/2, BAKHTAWARPUR ROAD, NH 1, BAKHTAWARPUR, Narela, Taluka: Narela, District: DELHI, State: Delhi, Pin: 110036 - में सिलेंडरों में सी.एन.जी; गैस का भरण एवं भंडारण- गैस सिलेंडर नियम, 2016 के अंतर्गत -अनुमोदन जारी करने के बारे में/Proposed Filling cum Storage Capicity of CNG at Khasra No, 65/11/2, 12/2, BAKHTAWARPUR ROAD, NH 1, BAKHTAWARPUR, Narela, Taluka: Narela, District: DELHI, State: Delhi, Pin: 110036 - under Gas Cylinder Rules 2016 - Grant of approval regarding.

महोदय/Sir (8),

कुपया आपके दि. 20/08/2020 के आवेदन सं. OIN554247 का संदर्भ ग्रहण करें/Please refer to your application No.OIN554247 dated 20/08/2020 .

प्रस्तावित सीएनजी भरने व अंडारण सुविधाओं का विवरण दर्शाता लेआउट आरेखण सं. , अनुमोदित की जाती है- अनुमोदन की शर्तै: - Conditions of the

Approval:

Following documents should be submitted at the time of grant of licence: (1)Structural adequacy with respect to the super structure with reference to static and dynamic load/vibration on full operation of all equipment along with supporting documents. (2)P&I diagram of compressor and dispenser should be submitted (3)CCE approval of compressor, pipeline, cascade and dispenser(4) Filling permission letter of cylinders attached with the cascade. (5) Risk analysis report prepared by a reputed engineering agency and its report shall be enclosed along with supporting documents. (6) Standard note to the effect that compressed gas shall be free from impurities like carbon monoxide, hydrogen sulphide and other sulphurous impurities and the moisture should be incorporated in the final drawing.

और प्रत्येक आरेखण की दो प्रतियां विधिवत पृष्ठांकित कर अनुमौदन के टोकन के रूप में अग्रेषित की जा रही है। अनुमोदित आरेखण के अनुसार सुविधाओं के पूर्ण होने पर गैस सिलॅंडर नियम, 2016 के फार्म जी के अंतर्गत अनुजप्ति जारी करने हेतु निम्नलिखित दस्तावेज प्रस्तुत किए जाए। / The सुविधाओं के पूर्ण हाल पर शस सिलंडर लियम, 2018 के फाम जा के अतंगत अनुजाप्त जारी करने हेतु निम्निलेखित दस्तावेज प्रस्तुत किए जाए। / The layout drawing No., showing the details of the proposed CNG Filling-cum-Storage facilities is approved Conditions of the Approval: Following documents should be submitted at the time of grant of licence: (1)Structural adequacy with respect to the super structure with reference to static and dynamic load/vibration on full operation of all equipment along with supporting documents. (2)P&I diagram of compressor and dispenser should be submitted (3)CCE approval of compressor, pipeline, cascade and dispenser(4) Filling permission letter of cylinders attached with the cascade. (5) Risk analysis report prepared by a reputed engineering agency and its report shall be enclosed along with supporting documents. (6) Standard note to the effect that compressed gas shall be free from impurities like carbon monoxide, hydrogen sulphide and other sulphurous impurities and the moisture should be incorporated in the final drawing.

and two copy of each drawing is forwarded herewith duly endorsed in token of approval. After completion of the facilities as per the approved drawing, you may submit the following documents for Grant of Licence in form 'G' of Gas Cylinders Rules, 2016.

प्रत्येक गैस के कुल सिलेंडरों को दर्शाता प्ररूप 'सी' में विधिवत भरा हुआ एवं हस्ताक्षरित आवेदन/ An application in form 'C' in duplicate duly filled and signed; showing total number of filling Points and CNG filled cylinders stored by you.(in triplicate)

गैस सिलेण्डर नियम, 2016 के तहत ऑनलाइन आवेदन पोर्टल पर उपलब्ध ई-मुगतान सुविधा के माध्यम से प्रति वर्ष रू 10000/- का लाइसँस शुल्क ऑनलाइन जमा किया जाना है ।/A license fee of Rs. 10000/- per year to be submitted online through e-payment facility available on online application portal under Gas Cylinders Rules, 2016.

3 अनुमोदित आरेखण के की 4 प्रतियां, पुनरीक्षण के पश्चात, उपरोक्त धर्तों के संदर्भ में यदि अपेक्षित हो/4 copies of the replica of the approved drawings, after due revision if required in r/o of above conditions.

उक्त नियम के नियम 17 के तहत आवश्यक दस्तावेजी सबूत के साथ (तीन प्रतियों में) भरण एवं भंडारण के परिचालन हेतु जिम्मेदार संयंत्र प्रभारी, संयंत्र पर्यवेक्षक परिचालको, आदि सहित संक्षम व्यक्तियाँ के नाम, योग्यता और अनुभव दर्शाता बायो-डाटा।/ Bio-data Indicating name, qualification and experience of the competent persons including manager, supervisors and operator responsible for filling and storage operations as required under rule 17 of the said rules with documentary evidence in duplicate.

5. अनुमोदित आरेखण के अनुसार गोदाम का निर्माण कार्य पूर्ण हो चुका है, इस आशय का प्रमाण पत्र। / A certificate to the effect that the facilities have been constructed as per approved drawing and complying conditions imposed as above, in duplicate.

भरण अनुमति के संदर्भी सहित प्रस्तावित सीएनजी सिलॅंडरी/कास्केड्स की विशिष्टियां, प्रमाण-पत्र के साथ / Particulars of CNG cylinders/cascades with certificates proposed to be filled with necessary references permitting filling thereof with certificate of cascade (in duplicate)

मुख्य विस्फोटक नियंत्रक से क्षमता रेटिंग अनुमोदन के संदर्भों के साथ कंप्रेसरों और डिस्पेंसरों की बनावट सहित विशिष्टियां/ Particulars of compressors and dispensers make, capacity rating references regarding approval from Chief Controller of Explosives with copy in duplicate.

मुख्य विस्फोटक नियंत्रक से क्षमता रेटिंग अनुमोदन के संदर्भों के साथ कंग्रेसरों और डिस्पेंसरों की बनावट सहित विशिष्टियां/ Specification and Test certificate of gas pipelines from competent engineers of your company under Gas Cylinder Rules 2016 in duplicate.

गैस सिलेंडर नियम 2016 के नियम 48 के तहत जिला मजिस्ट्रेट प्राधिकारी/पुलिस आयुक्त से अनापति प्रमाण पत्र के साथ उनके द्वारा विधिवत पृथ्ठांकित एक साइट प्लान(सूल + 2 जेरोक्स प्रतियां)। /NOC from the District Magistrate Authority/Commissioner of Police under Rule 48 of Gas Cylinder Rule 2016 with one site plan duly endorsed by hlm.(Original + 2 xerox copies)

यदि सीएनजी की सुविधाएं मौजूदा रिटेल आउटलेट में हैं, तो संशोधित लेआउट हुएंग में परिवर्धन एवं परिवर्तन के लिए पूर्व अनुमोदन हेतु Jt. Chief Controller of Explosives, North Circle, FARIDABAD को कृपया अलग से आवेदन करें। In case the CNG facilities are in an existing retail outlet, please apply to Jt. Chief Controller of Explosives, North Circle, FARIDABAD separately to seek prior approval for additions alteration in

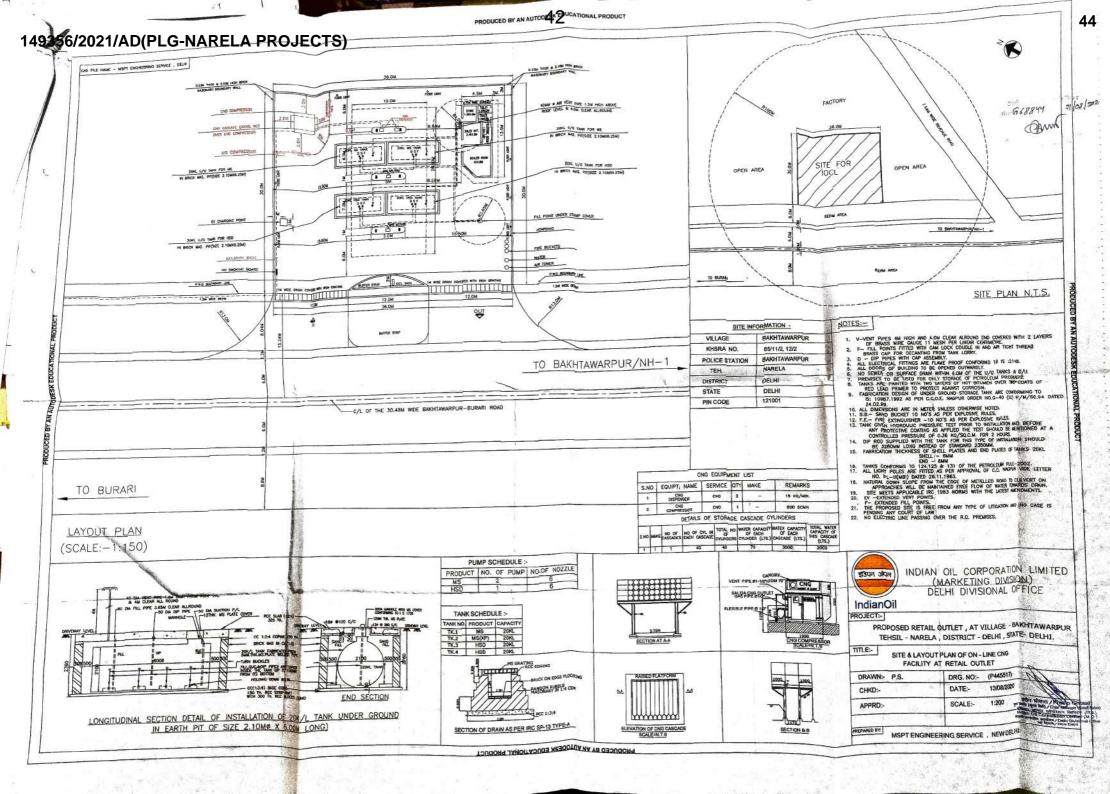
149356/2021/AD(PLG-NARELA PROJECTS)

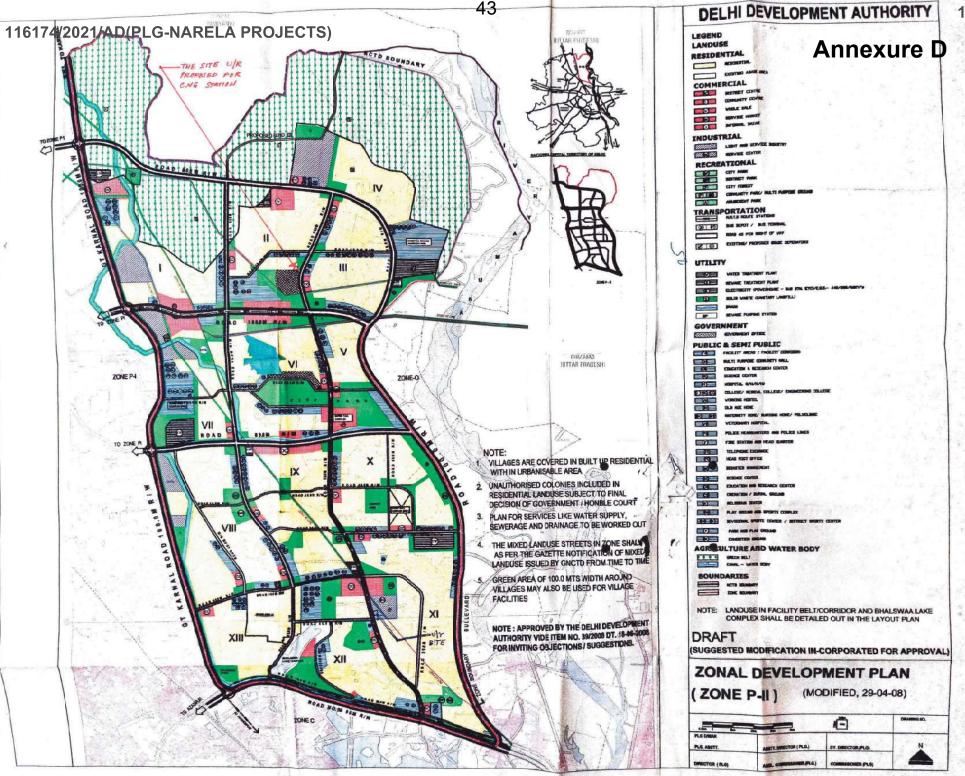
respect of the revised layout drawing.

भवदीय/Yours faithfully,

((आर.एन.मीना) (R.N.Meena)) संयुक्त मुख्य विस्फोटक नियंत्रक Jt. Chief Controller of Explosives फरीदाबाद/Farldabad

(अधिक जानकारी जैसे आवेदन की स्थिति, शुल्क तथा अन्य विवरण के लिए कृपया हमारी वेबसाइट http://peso.gov.in देखें ।)/(For more information regarding status, fees and other details please visit our website http://peso.gov.in)





Annexure E

रजिस्ट्री सं. डी.एल.-33002/99

भारत सरकार

REGISTERED No. D.L.-33002/99

GOVERNMENT OF INDIA



असाधारण

EXTRAORDINARY

प्राधिकार से प्रकाशित PUBLISHED BY AUTHORITY

सं. 324] दिल्ली, बृहस्पतिवार नवम्बर 21, 2019/कार्तिक 30, 1941

[रा.रा.रा.क्षे.दि. सं. 299

No. 324]

DELHI, THURSDAY, NOVEMBER 21, 2019/KARTIKA 30, 1941

[N.C.T.D. No. 299

भाग—IV PART—IV

राष्ट्रीय राजधानी राज्य क्षेत्र, दिल्ली सरकार GOVERNMENT OF THE NATIONAL CAPITAL TERRITORY OF DELHI

शहरी विकास विभाग

अधिसूचना

दिल्ली, 20 नवम्बर, 2019

सं.फा.7(128)/डीएलबी/2019/000580156/14600—15.—दिल्ली नगर निगम अधिनियम, 1957 (1957 का 66) की धारा 507 के खंड (क) द्वारा प्रदत्त शक्तियों का प्रयोग करते हुए राष्ट्रीय राजधानी क्षेत्र दिल्ली के उपराज्यपाल घोषणा करते हैं कि निम्न अनुसूची के कॉलम 3 में उल्लिखित गॉव के क्षेत्रों तथा कॉलम 1 में उल्लिखित राजस्व सम्पदा/जोन जो अब तक ग्रामीण क्षेत्रों के भाग हैं उन्हें ग्रामीण क्षेत्रों से हटाया जाएगा और अब उन्हें शहरी क्षेत्र के रूप में माना जाएगा, अर्थात् :—

अनुसूची

जिला का नाम	क्र. सं.	गाँव का नाम	शहरीकरण के लिए
		उत्तरी दिल्ली नगर निगम – 31 गॉंव	प्रस्तावित क्षेत्र का विवरण
01	02	03	04
उत्तर—पश्चिम	01	कुतुब गढ़	गॉवों की पुरानी अबादी के
			साथ–साथ पूरी राजस्व
			सम्पदा को शहरी घोषित
			किया जाता है ।
	02	जौनती	–वही–
	03	गढ़ी रिंधाला	–वही–
	04	पंजाब खोड़	–वही–
	05	पूठकलां	–वही–
	06	मुबारकपुर	–वही–
	07	निठारी	–वही–
	08	बेगमपुर	<u></u> -वही–

149356/2021/AD(PLG-NARELA PROJECTS)

2 DELHI GAZETTE : EXTRAORDINARY PART IV]

उत्तर	09	होलम्बी कलां	<u> </u>
OCCIC	10	हरेवली	— <u>व</u> ही—
	11	नरेला मामुरपुर	— _{यहा} — —वही—
	12	पनसाली	— _{यही} —
	13		— _{यही} — —वही—
	14	मामरपुर सनौठ	—यहा— —वही—
			—यहा— —वही—
	15	बरवाला	—13P—
	16	नरेला	<u> </u>
	17	लामपुर	– वही –
	18	नरेला बाकनेर	<u> </u>
	19	बाकनेर	–वही–
	20	कुरैनी	–वही–
	21	शाहबाद दौलतपुर	–वही–
	22	प्रहलादपुर बांगर	–वही–
	23	भोरगढ़	–वही–
	24	झंगोला	–वही–
	25	हिरनकी	–वही–
	26	बख्तावरपुर	–वही–
	27	घोघा	–वही–
	28	सिंघु	–वही–
	29	होलम्बी खुर्द	–वही–
	30	खेड़ा कर्ता	—वही—
पश्चिम	31	टिकरी कलां	—वही—
		दक्षिण दिल्ली नगर निगम — 29 गांव	
दक्षिण	32	दियोली	–वही–
	33	छतरपुर	—वही—
	34	सेदुल्लाजाब	–वही–
	35	राजपुर खुर्द मैदान गढ़ी	–वही–
	36	मैदान गढ़ी	–वही–
	37	सतबारी	−वही− −वही−
	38	शहुरपुर	–वही–
	39	गडईपुर	–वही–
	40	आया नगर	–वही–
	41	जोनपुरा	–वही–
	42	डेरा मंडी	<u> –ਹ</u> ਵੀ–
	43	भाटी	<u> </u>
	44	सुल्तानपुर	— <u>व</u> ही—
	45	असोला	–वही– –वही– –वही–
दक्षिण – पूर्व	46	पुल पहलादपुर	<u> </u>
61	47	जैतपुर	<u> </u>
	48	ताजपुर	-वही-
	49	मीतापर	–वही–
	50	मीटापुर मोलारबंद	–वही–
	51	आली	–वही–
	52	कोटला माहीग्राम	—यहा— —वही—
दक्षिण —पश्चिम	53	झड़ोदा कलां	_ਹਵੀ
पापाण पारपण	54	कापसहेड़ा	_ਰਹੀ _ਰਟੀ_
	55	मितराउं	–वही– –वही– –वही–
		मालागार	-वहा- -वही-
नई दिल्ली	56	सालारपुर रंगपुरी रजोकरी	—वहा— —वही—
गञ् ।५००।	57	\tau \tau \tau \tau \tau \tau \tau \tau	—वह।— —वही—
	58		-q5 - -A
	59	समालखा	—वही— —••
	60	गिटोरनी	–वही–
		पूर्वी दिल्ली नगर निगम — 19 गांव	

DELHI GAZETTE: EXTRAORDINARY [PART IV

उत्तर – पूर्व	61	मुस्तफाबाद	–वही–
	62	गोकुलपुर	<u> </u> -वही–
	63	जियाउद्दीनपुर	–वही–
	64	सभापुर शाहदरा	–वही–
	65	करावल नगर	<u></u> –वही–
	65	जौहरीपुर	<u> </u> -वही–
	66	सादतपुर	<u> </u> -वही–
	67	बिहारीपुर	<u> </u>
	68	खजुरी खा़स मीरपुर तुर्क	<u></u> –वही–
	70	मीरपुर तुर्क	–वही–
	71	गढ़ी मंडु	–वही–
शाहदरा	72	बाबरपुर मंडोली	—वही— —वही—
	73	मंडोली	–वही–
पूर्व	74	समसपुर जागीर	–वही–
	75	चिल्ला सरोदा बांगर	<u> </u> -वही–
	76	दलूपुरा	<u></u> –वही–
	77	दल्पुरा घड़ोली	<u> </u>
	78	घरोड़ा नाम का बांगर	<u> </u>
	79	कोंडली	—वही —

राष्ट्रीय राजधानी क्षेत्र दिल्ली के उपराज्यपाल के आदेश से तथा उनके नाम पर अनिल घिल्डियाल, उप सचिव (स्थानीय निकाय)

DEPARTMENT OF URBAN DEVELOPMENT **NOTIFICATION**

Delhi, the 20th November, 2019

No. F7(128)/DLB/2019/000580156/14600-15.—In exercise of the powers conferred by clause (a) of section 507 of the Delhi Municipal Corporation Act 1957 (66 of 1957), the Lt. Governor of the National Capital Territory of Delhi is pleased to declare that the areas of villages mentioned in column 3 of the Schedule below and falling in the revenue estate/District mentioned in column 1, hitherto part of the rural areas, shall, cease to be the rural areas and shall be deemed as Urban areas, namely:-

SCHEDILE

Name of District	Sl.	Name of Villages – North DMC –	Particular of the Area proposed to be
	No.	31 Villages	Urbanised
1	2	3	4
North West	1.	Qutubgarh	The old Abadis as well as the entire Revenue Estate of the said village declared as urban
	2.	Jaunti	-do-
	3.	Garhi Rindhala	-do-
	4.	Punjab Khor	-do-
	5.	Pooth Kalan	-do-
	6.	Mubarakpur	-do-
	7.	Nithari	-do-
	8.	Begampur	-do-
North	9.	Holambi Kalan	-do-
	10.	Harewali	-do-
	11.	Narela Mamurpur	-do-
	12.	Pansali	-do-
	13.	Mamurpur	-do-
	14.	Sannoth	-do-
	15.	Barwala	-do-
	16.	Narela	-do-
	17.	Lampur	-do-

149356/2021/AD(PLG-NARELA PROJECTS)

4 DELHI GAZETTE : EXTRAORDINARY PART IV]

	18.	Narela Bankner	-do-
	19.	Bankner	-do-
	20.	Kureni	-do-
	21.	Shahbad Daulatpur	-do-
	22.	Prahladpur Bangar	-do-
	23.	Bhorgarh	-do-
	24.	Jhangola	-do-
	25.	Hiranki	-do-
	26.	Bakhtawarpur	-do-
	27.	Ghoga	-do-
	28.	Singhu	-do-
	29.	Holmbi Khurd	-do-
	30.	Khera Kalan	-do-
West	31.	Tikri Kalan	-do-
		South DMC -	
		29 Villages	
South	32.	Deoli	-do-
	33.	Chattarpur	-do-
	34.	Saidullajab	-do-
	35.	Rajpur Khurd	-do-
	36.	Maidan Garhi	-do-
	37.	Satbari	-do-
	38.	Sahoorpur	-do-
	39.	Gadaipur	-do-
	40.	Aya Nagar	-do-
	41.	Jonapur	-do-
	42.	Dera Mandi	-do-
	43.	Bhati	-do-
	44.	Sultanpur	-do-
	45.	Asola	-do-
South East	46.	Pul Pehlad Pur	-do-
South East	47.	Jaitpur	-do-
	48.	Tajpur	-do-
	49.	Meethapur	-do-
	50.	Molarband	-do-
	51.	Aali	-do-
	52.	Kotla Mahigram	-do-
South West	53.	Jharoda Kalan	-do-
South West	54.	Kapashera	-do-
	55.	Mitraon	-do-
	56.	Salarpur	-do-
	50.	Saturpar	-uo-
New Delhi	57.	Rangpuri	-do-
	58.	Rajokari	-do-
	59.	Samalkha	-do-
	60.	Ghitorni	-do-
	30.	East DMC -	
		19 Villages	
North East	61.	Mustafabad	-do-
	62.	Gokulpur	-do-
	63.	Ziauddinpur	-do-
	64.	Sabhapur Shahdara	-do-
	65.	Karawal Nagar	-do-
	66.	Johripur	-do-
	67.	Sadatpur	-do-
	68.	Biharipur	-do-
	69.	Khajuri Khas	-do-
	70.	Mirpur Turk	-do-
	71	Garhi Mendu	-do-
Shahdara	71. 72.	Garhi Mendu Babarpur	-do- -do-

[PART IV DELHI GAZETTE : EXTRAORDINARY 5

	73.	Mandoli	-do-
East	74.	Samaspur Jagir	-do-
	75.	Chilla Saroda Bangar	-do-
	76.	Dallupura	-do-
	77.	Gharoli	-do-
	78.	Gharonda Neem ka	-do-
		Bangar	
	79.	Kondali	-do-

By Order and in the Name of Lt. Governor of the National Capital Territory of Delhi, ANIL GHILDIYAL, Dy. Director (Local Bodies)

MPD-2021 modified upto 31/12/2020

¹[Annexure- 4.0 (I)]

²[List of villages declared as Low Density Residential Area (LDRA) in Urban Extension:

1.	Sayurpur*	13.	Mehrauli*
2.	Satbari*	14.	Rajokri
3.	Chattarpur	15.	Samlakha
4.	Khanpur	16.	Ghitorni*
5.	Devli*	17.	Rangpuri*
6.	Bhatti*	18.	HolambiKhurd
7.	FatehpuriBeri*	19.	Bakoli
8.	Asola*	20.	Bakatawarpur
9.	Jounapur	21.	Hiranki
10.	Chandan Hula	22.	Bijwasan
11.	Gadaipur	23.	Bamnoli
12.	Sultanpur		

Note:

- i) ³[Transit Oriented Development (TOD) policy would not be applicable to the influence zone of MRTS corridors lying within the villages falling in Low Density Residential Area.]
- ii) Low Density Residential area in 5 villages mentioned at Sr. No. 1 to 5 shall be subject to relevant stipulations imposed by the Authority arising from Supreme Courts orders.
- iii) *Villages where low density residential development may be allowed in the areas other than those falling under Regional Park.
- iv) Any approved Layout/ Scheme falling in the above villages shall be deemed to have been approved under clause 3(4) of Development Code of MPD-2021.
- v) The term "Village" refers to "Revenue Village Boundary"].

¹ Modified vide S.O. 3173(E) dated 12-12-2014

² Added vide S.O. 1744 (E) dated 18-06-2013

³ Modified vide S.O. 1914(E) dated 14-07-2015

149356/2021/AD(PLG-NARELA PROJECTS)

एक कदम स्वच्छता की ओर

विपणन प्रभाग

Marketing Division

5@डियन ऑयल कॉर्पोरेशन लिपिटेड

विषणान प्रभाग : दिल्ली पण्डल कार्यालय वर्ल्ड ट्रेड सेन्टा, बाबर रोड, नई दिल्ली 110 001

Indian Oil Corporation Limited

Marketing Division : Delhi Divisional Office World Trade Center, Babar Road, New Delhi-110 001 Tel.: 46364444 (PBX) 23411545.

Internet Site http://www.iocl.com



Reference: DDO/RS/LOI/2014/VishalChauhan

Date: 15.03.2021

To

The Assistant Director (CL), Delhi Development Authority, Commercial Land Branch, A-116, A-Block, Vikas Sadan, INA, New Delhi - 110023

Subject: Regarding NOC for setting up of MS/HSD/CNV/EVC Station of IOCL by the LOI Holder, Shri Vishal

Dear Sir

This has reference to your letter reference F.13(24)2019/NOC/Pvt.Land/521 dated 09.03.2021 raising

Our point-wise replies are as under:

- 1. M/s Indian Oil Corporation Limited issued LOI in favour of Shri Vishal Chauhan vide reference No. N/2016/IN000661/DEL/000001/1101/00001 dated 02.12.2016 for the location "Bakhtawarpur to Burari Road", District North Delhi, State Delhi. The above referred LOI is issued for setting up retail outlet to dispense Motor Spirit, High Speed Diesel, Compressed Natural Gas and Electronic Vehicle Charging Station. This is in line with Government of India directives towards "Green Initiatives" through petrol stations. Further, it may kindly be noted that the LOI holder has offered land in Khasra No. 65/11/2(0-12), 12/2(3-19), 65/11/2 & 65/12/2 which has been found feasible for setting up of retail outlet as per norms. The necessary procedure for obtaining CLU on the proposed land & NOC is a long drawn process, hence the LOI in favour of Shri Vishal Chauhan is still alive and active and will remain so till he obtains necessary clearances like CLU & NOC.
- 2. As desired, colour copy of the PESO approved drawing depicting all facilities along with PESO letter of reference A/G/NCDL07/131(G68844) dated 21.08.2020 attached for your kind perusal.
- 3. The road abutting the proposed petrol station, i.e. Burari-Bakhtawarpur Road, is an approved road as per revenue records and approved by PWD. Necessary letter from PWD clarifying the ROW is attached herewith for your kind perusal.

The above is for your kind information. We request your goodself to kindly issue necessary approval for CLU to enable us to obtain NOC for the petrol pump.

Thanking You

Yours faithfully

For Indian Oil Corporation Limited

Dy General Manager (RS)

पंजीकृत कार्यालय : जी-9, अली यावर जंग मार्ग, बान्द्रा (पूर्व), मुम्बई-400 051 Regd. Office: G-9, Ali Yavar Jung Marg, Bandra (East) Mumbai-400 051 (India)

CIN: L23201 MH1959 GOI 011388

नरेला	प्रोजेक्ट
mA → .	11

20-01-2021

INDIA NON JUDICIA



Government of National Capital Territory of Delhi

e-Stamp

सत्यमेव जयते

Certificate No.

Certificate Issued Date

Account Reference Unique Doc. Reference

Purchased by

Description of Document

Property Description

Consideration Price (Rs.)

First Party

Second Party

Stamp Duty Paid By

Stamp Duty Amount(Rs.)

IN-DL33441669749783T

20-Jan-2021 11:31 AM

IMPACC (IV)/ dl782603/ DELHI/ DL-DLH

SUBIN-DLDL78260369827563899444T

VISHAL CHAUHAN

Article Undertaking

Not Applicable

(Zero)

VISHAL CHAUHAN

Not Applicable

VISHAL CHAUHAN

(One Hundred only)





...Please write or type below this line....

UNDERTAKING

I, VISHAL CHAUHAN, S/o Sh. JAGBIR SINGH, R/o 1772, FIRST FLOOR, OUTRAM LINE, KINGSWAY CAMP, GTB NAGAR, DELHI-110009, do hereby solemnly affirm and declare as under:

> AZAD KUMAR Advocate Regd. No. 2189 Area Delhi

Cont page.....2

(2)

- That I have applied for Planning permission for setting up Petrol Pump on Khasra No. 65/(11/2-12/2), Village Bakhtawarpur, Delhi-110036.
- That Village Bakhtawarpur, Delhi-110036 falls under Low Density Residential Area.
- That I understand that Delhi Development Authority has not prepared Layout Plan for this area.
- 4. That I agree for a temporary permission of 5 years or till the layout plan is prepared (whichever is earlier).
- 5. That in case layout plan by DDA does not incorporate/ relocate our plot, then we will shift/ close the retail outlet at our own cost.

Deponent

Verification:

I, the above-named lessee(s), do hereby at Delhi on this day of 20th day of January 2021 verify that contents of the above undertaking are true and correct to my / our knowledge and belief and nothing is false therein or has been concealed therefrom.

AZAD KUMAR
Advocate
Regd. No. 2189
Area Delhi
GOLT. OF INDIE

CABIN No. 33 I.T.O. Lane, Azad Bhawan Rose New Delhi-110 002

> ATTESTED Aguel Kui

> NEW DELHI (INDIA)

2 0 JAN 2021

Deponent